

PLANNING DIVISION



2600 Hollywood Boulevard Room 315 Hollywood, FL 33022 File No. (internal use only):_____

GENERAL APPLICATION

Hollywood, FL	33
DIAMAND SOLD TO SOLD T	
Tel: (954) 921-3471 Fax: (954) 921-3347	L
This application must be completed in full and submitted with all documents to be placed on a Board or Committee's agenda.	Z E Is F
The applicant is responsible for obtaining the appropriate checklist for each type of application.	[] [] []
Applicant(s) or their authorized legal agent must be present at all Board or Committee meetings.	\ \ \ \
At least one set of the submitted plans for each application must be signed and sealed (i.e. Architect or Engineer).	- N А
Documents and forms can be accessed on the City's website at	A F
http://www.hollywoodfl.org/Do cumentCenter/Home/View/21	If L

APPLICATION TYPE (CHECK ONE):
☐ Technical Advisory Committee ☐ Historic Preservation Board
☐ City Commission ☐ Planning and Development Board
Date of Application: 08/21/18
Location Address: 1200 Sheridan Street Hollywood, FL 33019
Lot(s):Block(s):Subdivision:
Folio Number(s): 5142 1100 0010 and 5142 1100 0080
Zoning Classification: GU Land Use Classification: 82 forest, parks, rec. areas
Existing Property Use: wooded, vacant land Sq Ft/Number of Units:
Is the request the result of a violation notice? () Yes (XNo If yes, attach a copy of violation.
Has this property been presented to the City before? If yes, check all that apply and provide File Number(s) and Resolution(s):
☐ Economic Roundtable ☐ Technical Advisory Committee ☐ Historic Preservation Board
☐ City Commission ☐ Planning and Development
Explanation of Request: Proposing a 75' x 75' compound with a 300' self supporting tower, a 32' x 24' prefab building, and a 100Kw generator w/ a
500 gallon diesel belly tank.
,
Number of units/rooms: Sq Ft:
Value of Improvement: \$750,000 Estimated Date of Completion: March 2019
Will Project be Phased? () Yes ()No If Phased, Estimated Completion of Each Phase
Name of Current Property Owner: Broward County
Address of Property Owner: 115 S Andrews Ave, Fort Lauderdale, FL 33301
Telephone: 954-205-9779 Fax: Email Address: jdezayas@broward.org
Name of Consultant/Representative/Tenant (circle one):
Address: 115 S Andrews Ave, Fort Lauderdale, FITelephone: 954-205-9779
Fax: Email Address: _jdezayas@broward.org
Date of Purchase: Is there an option to purchase the Property? Yes () No ()
If Yes, Attach Copy of the Contract.
List Anyone Else Who Should Receive Notice of the Hearing: Jay Hammack
Address: 8000 West Sunrise Blvd, Plantation, FL 33322 Email Address:
Iav.Hammack@MotorolaSolutions.com

PLANNING DIVISION



2600 Hollywood Boulevard Room 315 Hollywood, FL 33022 File No. (internal use only):

GENERAL APPLICATION

CERTIFICATION OF COMPLIANCE WITH APPLICABLE REGULATIONS

The applicant/owner(s) signature certifies that he/she has been made aware of the criteria, regulations and guidelines applicable to the request. This information can be obtained in Room 315 of City Hall or on our website at www.hollywoodfl.org. The owner(s) further certifies that when required by applicable law, including but not limited to the City's Zoning and Land Development Regulations, they will post the site with a sign provided by the Office of Planning and Development Services. The owner(s) will photograph the sign the day of posting and submit photographs to the Office of Planning and Development Services as required by applicable law. Failure to post the sign will result in violation of State and Municipal Notification Requirements and Laws.

(I)(We) certify that (I) (we) understand and will comply with the provisions and regulations of the City's Zoning and Land Development Regulations, Design Guidelines, Design Guidelines for Historic Properties and City's Comprehensive Plan as they apply to this project. (I)(We) further certify that the above statements and drawings made on any paper or plans submitted herewith are true to the best of (my)(our) knowledge. (I)(We) understand that the application and attachments become part of the official public records of the City and are not returnable.

Signature of Current Owner:	Date:
PRINT NAME: JOSÉ M. DETAYAS	Date:
Signature of Consultant/Representative:	Date:
PRINT NAME:	Date:
Signature of Tenant:	Date:
PRINT NAME:	Date:
Current Owner Power of Attorney	
I am the current owner of the described real property and that I am aware of the nature to my property, which is hereby made by me to be my legal representative before the Committee) relative to all matters concerning this application.	and effect the request for or I am hereby authorizing (Board and/or
Sworn to and subscribed before me this Ash day of August Notary Public State of Florida Lisa T Bolden My Commission FF 976892 Expires 03/30/2020 Print Name	Current owner U. De Toyns
State of Florida	2-1-1/100
My Commission Expires: 7070 (Check One) Personally known to me: OR V Produced Identification	tifications / Manners (1000)

PROJECT TITLE:

SCHEDULE "A" SKETCH OF DESCRIPTION PARCEL: ESTATE:

Description:

PURPOSE:

A PORTION OF THE NORTHEAST ONE-QUARTER (NE 1/4) OF THE SOUTHWEST ONE-QUARTER (SW 1/4) OF THE NORTHWEST ONE-QUARTER (NW 1/4) OF SECTION 11, TOWNSHIP 51 SOUTH, RANGE 42 EAST, BEING MORE PARTICULARLY DESCRIBED AS FOLLOWS:

COMMENCING AT THE SOUTHWEST CORNER OF NORTHWEST ONE-QUARTER (NW 1/4) OF SAID SECTION 11; THENCE NORTH 88°0610" EAST ALONG THE SOUTH LINE OF THE NORTHWEST ONE-QUARTER (NW 1/4) OF SAID SECTION 11, A DISTANCE OF 830.59 FEET; THENCE NORTH 01°13'56" EAST, A DISTANCE OF 971.19 FEET TO THE NORTH LINE OF THE SOUTH 304.63 FEET OF THE NORTHEAST 1/4 OF THE SOUTHWEST 1/4 OF THE NORTHWEST 1/4 OF SAID SECTION 11; THENCE NORTH 88°00'05" EAST ALONG SAID LINE, FOR A DISTANCE OF 74.95 FEET TO THE POINT OF BEGINNING; THENCE NORTH 23°54'58" EAST, A DISTANCE OF 85.96 FEET; THENCE SOUTH 66°06'36" EAST, A DISTANCE OF 80.18 FEET; THENCE SOUTH 24°00'05" WEST, A DISTANCE OF 90.17 FEET TO THE WESTERLY LINE OF THOSE LANDS DESCRIBED IN OFFICIAL RECORDS BOOK 23507, PAGE 0417; THENCE NORTH 47°39'51" WEST ALONG SAID LINE, FOR A DISTANCE OF 55.42 FEET; THENCE SOUTH 88°00'05" WEST, A DISTANCE OF 30.53 FEET TO THE POINT OF BEGINNING.

SAID LANDS SITUATE, LYING AND BEING IN BROWARD COUNTY, FLORIDA; CONTAINING 6,464 SQUARE FEET OF 0.148 ACRES MORE OR LESS.

Surveyors Notes

- This Sketch of Description is not valid without the signature and original raised seal of the signing Florida licensed Professional Surveyor and Mapper.
- 2. This Sketch of Description is based upon a Map of ALTA / NSPS Land Title Boundary and Topographic Survey executed by this firm, dated August 2018, Job No. 6166 17 0575.240.
- 3. Lands shown hereon were not abstracted by this firm for matters of record, such as easements, right of way, ownership or other instruments of record. Non-surveyed lines, references to ownership, parcel identification numbers, and instruments of record shown hereon are based upon information provided by the Broward County Property Appraiser's Office.
- 4. Bearings, coordinates and elevations shown hereon are relative to the Florida State Plane Coordinate System, East Zone (0901), North American Datum of 1983, 2011 adjustment and; the North American Vertical Datum of 1988 (NAVD 88) based on Global Positioning System (GPS) measurements to National Geodetic Survey (NGS) Continuously Operating Reference Stations (CORS) network.
- 5. The legal description shown hereon was prepared by this firm at the direction of the client.
- 6. This Sketch of Description is certified to and for the exclusive use of MOTOROLA SOLUTIONS.

CHARLES B. GARDINER

FLORIDA PROFESSIONAL SURVEYOR AND MAPPER

THIS IS NOT A SURVEY

Section 11, Township

amec
foster
wheeler

Sketch of Description
West Lake Park - Tower Site
Section 11, Township 51 South, Range 42 East,Broward County, Florida

Amec Foster Wheeler Environment & Infrastructure, Inc. 550 Northlake Boulevard

Altamonte Springs, FL 32701 USA Phone: (407) 522-7570 Fax: (407) 522-7576 Certificate of Authorization Number LB-0007932

 SCHEDULE "A"
SKETCH OF DESCRIPTION
PARCEL:
ESTATE:
PURPOSE:

Folio Number: 5142 11 00 0010 Owner: BROWARD COUNTY BOARD OF **COUNTY COMMISSIONERS** OFFICIAL RECORDS BOOK 7920, PAGE 0644 \$ 66°06'36" E 80.18' Point of Beginning N88°00'05"E 74.95' - S 88°00'05" W 30.53' North Line of the South 304.63' of the NE 1/4, SW 1/4, NW 1/4 971. **GRAPHIC SCALE** (IN FEET) 1 inch = 20 ft. N88°0610"E 830.59' Folio Number: 5142 10 27 0010 South Line of the NW 1/4 Folio Number: 5142 11 00 0080 Owner: CITY OF HOLLYWOOD DEPT OF Owner: BROWARD COUNTY BOARD OF COMMUNITY & ECONOMIC DEV **COUNTY COMMISSIONERS** Point of Commencement OFFICIAL RECORDS BOOK 23507, PAGE 0417 SW corner of NW 1/4 Section 11 Township 51 South, Range 42 East THIS IS NOT A SURVEY

PROJECT TITLE:

Sketch of Description West Lake Park - Tower Site

Section 11, Township 51 South, Range 42 East, Broward County, Florida



Amec Foster Wheeler Environment & Infrastructure, Inc. 550 Northlake Boulevard

Altamonte Springs, FL 32701 USA
Phone: (407) 522-7570 Fax: (407) 522-7576
Certificate of Authorization Number LB-0007932

DATE	BY		DESC	RIPTION
REVISION				
DRAWN I DATE: .		MR /2018	CHKD. B'	Y: <u>CBG</u> 08/01/2018
JOB No 6166170		SCA 1" =	ALE: = 20'	SHT. 2 OF 2
DRAWING	NAME:	11.WEST	LAKE PA	ARK-alta.dwg

NODO-FS1/PROJECTS(8374/2017)6166170575.240 - MOTOROLA BROWARD CO. A&E.WEST LAKE PARK100 CIVIL 3D 2016/11.WEST LAKE PARK-ALTA.DWG

West Lake Park Site Photos



West Lake Park Site Photos



West Lake Park Site Photos



WLP Facing South From NW Parking Lot



WLP facing South towards maintenance area gate



WLP facing South looking into maintenance area gate



WLP facing west looking at proposed site area



WLP facing south just north of proposed site location



WLP facing North, Area South of Proposed Site Location



WLP facing West, Area East of Proposed Site Location



WLP facing West, In front of Proposed Site Location looking at cellular tower



WLP facing East, Area West of Proposed Site Location



WLP Facing East, Area West of Proposed Site Location



WLP facing North, Area North of Proposed Site Location





Hollywood Cell Tower Site 514211000010 & 514211000080



LOCATION MAP

SURVEYOR'S NOTES

- This map of survey is not valid without the signature and the original raised seal of the signing Florida licensed surveyor and mapper.
- The Legal Description shown hereon was prepared by this firm at the client's request. This map of survey identifies the boundary of the lease parcel, features within the survey limits shown hereon, as specified by the client.
- Bearings, coordinates and elevations shown hereon are relative to the Florida State Plane Coordinate System, East Zone (0901), North American Datum of 1983, 2011 adjustment and; the North American Vertical Datum of 1988 (NAVD 88) based on Global Positioning System (GPS) measurements to National Geodetic Survey (NGS) Continuously Operating Reference Stations (CORS) network.
- Dimensions shown hereon contain horizontal grid distances and are based upon field measurements utilizing the United States Survey Foot, unless indicated otherwise.
- The field data acquisition phase of this survey was completed on July 19, 2017, as documented in AmecFW field book 1313, Pages 42-46. Updates have been completed as identified bellow.
- 6. This survey does not address the identification or location of jurisdictional wetlands or sovereign lands that may or may not lie within or adjacent to the lands surveyed.
- 7. According to Federal Emergency Management Agency Flood Insurance Rate Map, Broward County Florida, Map Number 12011 C 0569 H; Effective date: August 18, 2014, the property described hereon is located in Zone AE (EL5) Special Flood Hazard area subject to inundation by the 1% annual chance flood (Base Flood Elevations determined).
- 8. Lands shown hereon were not abstracted by this firm for matters of record, such as easements, right of way, ownership or other instruments of record. Non-surveyed lines, references to ownership, parcel identification numbers, and instruments of record shown hereon are based upon information provided by the Broward County Property Appraiser's Office.

(continue on page 2)

INTERSTATE 595 INTERSTATE 595

R 42 E

Description Lease Area

A PORTION OF THE NORTHEAST ONE-QUARTER (NE 1/4) OF THE SOUTHWEST ONE-QUARTER (SW 1/4) OF THE NORTHWEST ONE-QUARTER (NW 1/4) OF SECTION 11, TOWNSHIP 51 SOUTH, RANGE 42 EAST, BEING MORE PARTICULARLY DESCRIBED AS FOLLOWS:

COMMENCING AT THE SOUTHWEST CORNER OF NORTHWEST ONE-QUARTER (NW 1/4) OF SAID SECTION 11; THENCE NORTH 88°0610" EAST ALONG THE SOUTH LINE OF THE NORTHWEST ONE-QUARTER (NW 1/4) OF SAID SECTION 11, A DISTANCE OF 830.59 FEET; THENCE NORTH 01°13′56" EAST, A DISTANCE OF 971.19 FEET TO THE NORTH LINE OF THE SOUTH 304.63 FEET OF THE NORTHEAST 1/4 OF THE SOUTHWEST 1/4 OF THE NORTHWEST 1/4 OF SAID SECTION 11; THENCE NORTH 88°00′05" EAST ALONG SAID LINE, FOR A DISTANCE OF 74.95 FEET TO THE POINT OF BEGINNING; THENCE NORTH 23°54′58" EAST, A DISTANCE OF 85.96 FEET; THENCE SOUTH 66°06′36" EAST, A DISTANCE OF 80.18 FEET; THENCE SOUTH 24°00′05" WEST, A DISTANCE OF 90.17 FEET TO THE WESTERLY LINE OF THOSE LANDS DESCRIBED IN OFFICIAL RECORDS BOOK 23507, PAGE 0417; THENCE NORTH 47°39′51" WEST ALONG SAID LINE, FOR A DISTANCE OF 55.42 FEET; THENCE SOUTH 88°00′05" WEST, A DISTANCE OF 30.53 FEET TO THE POINT OF BEGINNING.

SAID LANDS SITUATE, LYING AND BEING IN BROWARD COUNTY, FLORIDA; CONTAINING 6,464 SQUARE FEET OF 0.148 ACRES MORE OR LESS.

Certification:

To MOTOROLA:

This is to certify that this map and the survey on which it is based were made in accordance with the 2016 Minimum Standard Detail Requirements for ALTA/NSPS Land Title Surveys, jointly established and adopted by ALTA and NSPS, and includes Items 1, 2, 3, 4, 5, 7(a), 8 and 13 of Table A thereof. The field work was completed on June 13, 2017.

For the Company,
AMEC Foster Wheeler Environment & Infrastructure, Inc.

CHARLES B. GARDINER

FLORIDA PROFESSIONAL SURVEYOR AND MAPPER LICENSE NO. LS 5046

NO. DATE REVISION

1 10/25/2017 Added Note # 8, updated site address
2 07/19/2018 Revised proposed shelter and fence location
3 08/02/2018 Updated to meet ALTA / NSPS requirements, added sheets 2 and 3

amec foster wheeler

AMEC FOSTER WHEELER
FENVIRONMENT & INFRASTRUCTURE, INC.
550 Northlake Boulevard
Altamonte Springs, FL 32701 USA
Phone: (407) 522-7570
Fax: (407) 522-7576
Certificate of Authorization Number LB-0007932

CLIENT:

Section 11, Township 51 South, Range 42 East, Broward County, Florida

MOTOROLA SOLUTIONS

8000 WEST SUNRISE BLVD. PLANTATION, FLORIDA 33322

PHONE: (954) 723-5000

BROWARD COUNTY - WEST LAKE PA
1200 SHERIDAN STREET
HOLLYWOOD, FL 33019

AMEC PROJECT NO:	6166170575.240	
DRAWN BY: M. RAMOS	CHECKED BY:	C.B. GARDINER
APPROVED BY:	DATE: 01/18/2	017

Map of ALTA / NSPS Land Title and Topographic Survey

Sheet 1 of 3

SURVEYOR'S NOTES

continued from page 1

- Agreement between Broward County and the City of Hollywood recorded January 5, 1979
 recorded in Official Records Book 7968, Page 455. --- The surveyed parcel lies within a portion
 of those lands described as "APPROXIMATELY 70 ACRES".
- Ordinance recorded in Official Records Book 9992, Page 242 (changing zoning of aprox 70 acres). —The surveyed parcel lies within a portion of those lands described as "APPROXIMATELY 70 ACRES".
- Conservation Easement Deed recorded April 12, 1993 in Official Records Book 20545, Page 431. — The Conservation Easement does not appear to lie within the surveyed parcel.
- Resolution recorded Official Records Book 21030, Page 348.--- The surveyed parcel lies within a portion of those lands described as "95 ACRE TRACT".
- 5. Agreement recorded Official Records Book 24149, Page 948.— The surveyed parcel lies within a portion of those lands described as "WEST LAKE PARK".
- Bill of Sale recorded in Official Records Book 25118, Page 852.— Lands described in this
 document do not appear to lie within the surveyed parcel.
- Easement recorded in Official Records Book 25118, Page 925 (waterline), as re-recorded in Official Records Book 27265, Page 337.— Lands described in this document do not appear to lie within the surveyed parcel.
- 8. Conservation Easement Deed recorded in Official Records Book 25263, Page 720. Lands described in this document do not appear to lie within the surveyed parcel.
- FPL Easement recorded in Official Records Book 25732, Page 936. Lands described in this
 document do not appear to lie within the surveyed parcel.
- Declaration of Landfill Closure recorded in Official Records Book 27447, Page 455. -- The surveyed parcel does not lie within those lands described in Official Records Book 27447, Page 455.
- 11. Easement Agreement recorded in Official Records Book 31932, Page 645. --Lands described in Exhibit A and B do not appear to lie within the surveyed parcel.
- Declaration of Covenants, Conditions and Restrictions recorded in Official Records Book 31189, Page 1342, as corrected in Official Records Book 37687, Page 1258. -- The surveyed parcel does not appear to lie within those lands described in Official Records Book 37687, Page 1258.
- 13. Courtesy Notice of Super Priority Status of City of Dania Beach Code Enforcement Liens recorded May 13, 2010 in Official Records Book 47083, Page 1671. -- The surveyed parcel does not appear to lie within those lands described in Official Records Book 47083, Page 1671.
- 14. Conservation Easement recorded in Official Records Book 22795, Page 66, as amended by Amendment to Conservation Easement recorded December 6, 2010 in Official Records Book 47562, Page 812. -- The Conservation Easement does not appear to lie within the surveyed parcel
- 15. Restrictions recorded in Official Records Book 44349, Page 665. The surveyed parcel appears to lie within a portion of those lands described as "West Lake Regional Park".
- 16. Courtesy Notice of Super Priority Status of City of Dania Beach Code Enforcement Liens recorded in Official Records Book 47083, Page 1671. (Same as item 13)



ACCURATE REVISION

amec
foster
wheeler

AMEC FOSTER WHEELER
ENVIRONMENT & INFRASTRUCTURE, INC.
550 Northlake Boulevard
Altamonte Springs, FL 32701 USA
Phone: (407) 522-7570
Fax: (407) 522-7576

CLIENT:



8000 WEST SUNRISE BLVD. PLANTATION, FLORIDA 33322

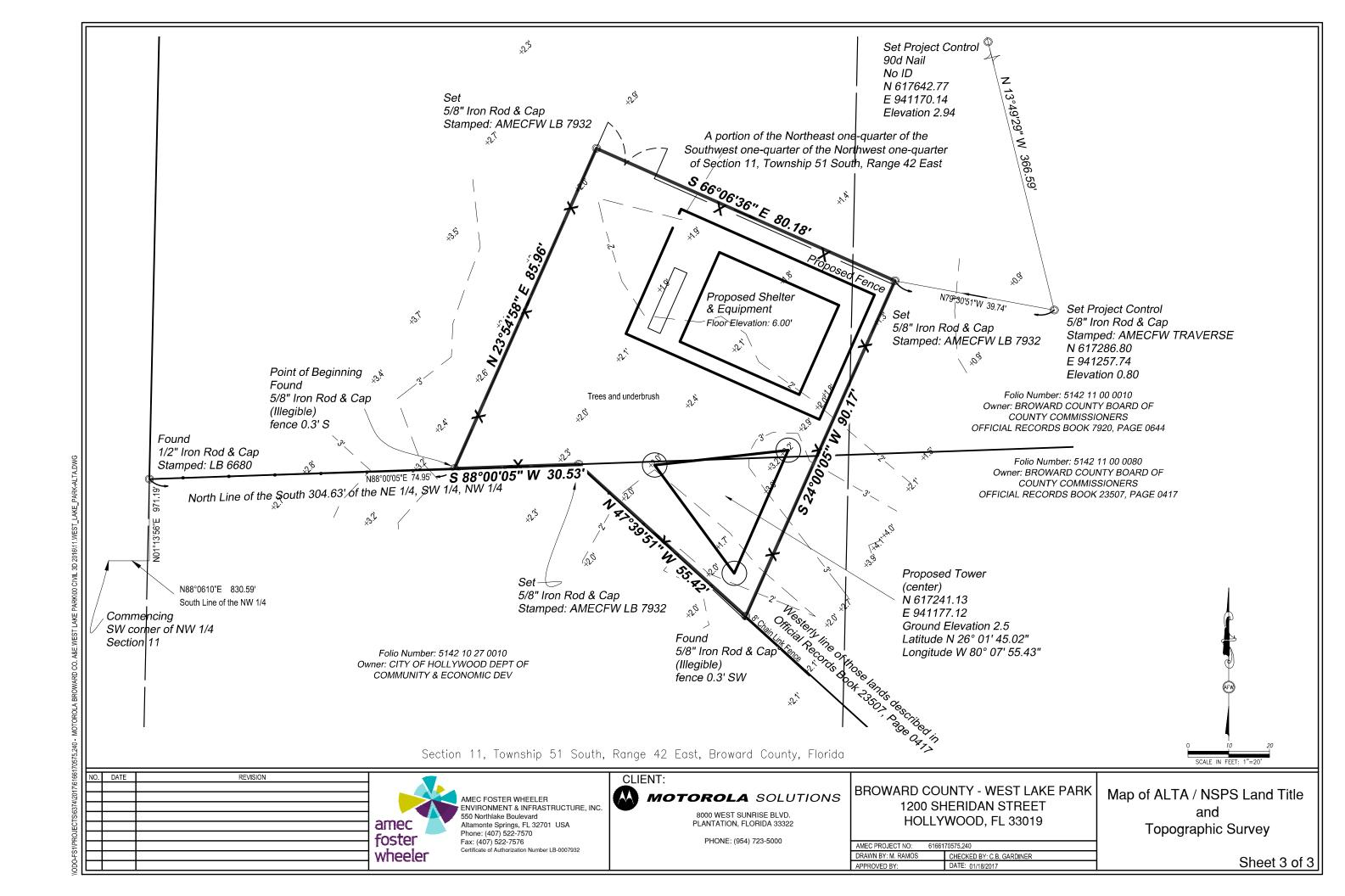
PHONE: (954) 723-5000

BROWARD COUNTY - WEST LAKE PARK 1200 SHERIDAN STREET HOLLYWOOD, FL 33019

AMEC PROJECT NO: 61	66170575.240
DRAWN BY: M. RAMOS	CHECKED BY: C.B. GARDINER
APPROVED BY:	DATE: 01/18/2017

Map of ALTA / NSPS Land Title and Topographic Survey

Sheet 2 of 3



BROWARD COUNTY- WEST LAKE PARK

1200 SHERIDAN STREET, HOLLYWOOD FL 33019

l II	NDEX OF DRAW	/INGS
SHEET NO	SHEET NAME	CURRENT REV.
CS-000	COVER	
SU-100	SURVEY	
SP-001	ENLARGED SITE PLAN	
SP-002	SITE SECTION	
SP-003	SITE SECTION	
C-100	ELEVATIONS	
C-101	ELEVATIONS	
C-200	NORTH ELEVATION	
C-201	SOUTH ELEVATION	
C-202	EAST ELEVATION	
C-203	WEST ELEVATION	

NOT FOR CONSTRUCTION

SYMBOL LE	GEND	ABBI	REVIATIONS						
	DIMENSION NOTE:	ADA	: AMERICANS WITH DISABILITIES ACT	EWC	: ELECTRIC WATER COOLER	MAX.	: MAXIMUM	SAN.	: SANITARY
	ALL DIMENSIONS ARE TAKEN TO AND FROM THE STRUCTURAL FACE OF THE WALL UNLESS OTHERWISE	A.F.F.	: ABOVE FINISHED FLOOR	EXIST.	: EXISTING	MECH.	: MECHANICAL	DWG.	: DRAWING
DET#	NOTED. GENERAL CONTRACTOR TO INFORM ARCHITECT OF DISCREPANCIES WHEN FOUND. GENERAL	ALT.	: ALTERNATIVE	EXT.	: EXTERIOR	MIN.	: MINIMUM	S.C.	: SOLID CORE
	CONTRACTOR SHALL NOT SCALE CONSTRUCTION DRAWINGS. ROUNDING OF LENGTHS ONLY ALLOWED AS	ALUM.	: ALUMINUM	FD.	: FLOOR DRAIN	MISC.	: MISCELLANEOUS	SCH.	: SCHEDULE
SHEET	INDICATED IN THE PLANS.	APPROX.	: APPROXIMATE	FE.	: FIRE EXTINGUISHER	MTL	: METAL	SH.	: SHINGLES
		BD.	: BOARD	FEC	: FIRE EXTINGUISHER CABINET	N.I.C.	: NOT IN CONTRACT	SHT.	: SHEET
DING SECTION	WALL SIZES:	BLDG.	: BUILDING	FIN	: FINISH	NTS.	: NOT TO SCALE	SHV.	: SHELVING
L SECTION MARKER	GENERAL CONTRACTOR TO REFER TO WALL AND PARTITION TYPE SCHEDULES FOR WALL SIZING, RATING	BLK.	: BLOCK	FR.	: FIRE RATING	NO./#	: NUMBER	SPEC.	: SPECIFICATION
	AND ASSEMBLY. ALL SIZES SHOWN IN PLANS ARE ACTUAL UNLESS OTHERWISE INDICATED.	вот.	: BOTTOM	FT.	: FOOT/FEET	O.C.	: ON CENTER	SQ.	: SQUARE
_		C.J.	: CONTROL JOINT	FTG.	: FOOTING	O.D.	: OUTSIDE DIAMETER	SQ. FT.	: SQUARE FOOT
	<u> </u>	CL.	: CENTER LINE	GALV.	: GALVANIZED	O.H.	: OVERHEAD	SST.	: STAINLESS STEEL
DET#	X' - X" X.X'	CLG.	: CEILING	GFI.	: GROUND FAULT CIRCUIT INTERRUPT	OPP.	: OPPOSITE	STL.	: STEEL
SHEET		CLR.	: CLEAR	GL.	: GLASS	PARTN.	: PARTITION	SUP.	: SUPPLY
		CMU.	: CONCRETE MASONRY UNIT	GYP.	: GYPSUM	PT.	: PAINT	TG.	: TEMPERED GLASS
TRIOD ELEVATION		C.O.	: CLEAN OUT	H.C.	: HOLLOW CORE	PLG.	: PILING	TEMP.	: TEMPORARY
RIOR ELEVATION	FINISHED ELEVATION SPOT ELEVATION ALIGN	COL.	: COLUMN	H.D.G.	: HOT DIPPED GALVANIZED	PLYWD.	: PLYWOOD	THK.	: THICKNESS
KER ONE WALL		CONC.	: CONCRETE	HDR.	: HEADER	PNL.	: PANEL	TYP.	: TYPICAL
		CTR.	: CENTER	HDWR.	: HARDWARE	PREFAB.	: PREFABRICATED	U.E.	: UNDERGROUND ELECTRIC
DET#		DIA.	: DIAMETER	HT.	: HEIGHT	PRELIM.	: PRELIMINARY	U.G.	: UNDER GROUND
		DBL.	: DOUBLE	HVAC.	: HEATING, VENTILATING, AND	PSF.	: POUNDS PER SQUARE FOOT	UL	: UNDERWRITERS
		DEMO	: DEMOLITION		AIR CONDITIONING	PSI.	: POUNDS PER SQUARE INCH	-	LABORATORIES, INC.
SHEET		DET.	: DETAIL	ID.	: INSIDE DIAMETER	PT	: PRESSURE TREATED	VENT.	: VENTILATOR
		DF.	: DRINKING FOUNTAIN	IN	: INCH	R	: RADIUS	VERT.	: VERTICAL
		DIM.	: DIMENSION	INCL	: INCLUDED	REC.	: RECESSED	VIF.	: VERIFY IN FIELD
DET#		DN.	: DOWN	INSUL	: INSULATION	REF.	: REFERENCE	VTR.	: VENT THRU PIPE
		D.S.	: DOWN SPOUT	INT.	: INTERIOR	RCP.	: REFLECTED CEILING PLAN	WC.	: WATER CLOSET
ERIOR ELEVATION		DWG.	: DRAWING	KD.	: KILN DRIED	REINF.	: REINFORCING	WD.	: WOOD
KER MULTIPLE		EA.	: EACH	LAM.	: LAMINATED	REQD.	: REQUIRED	WH.	: WATER HEATER
ALLS		E.F.	: EXHAUST FAN	LAV.	: LAVATORY	REV.	: REVISION	WP.	: WATERPROOF
Γ# : REFERS TO DETAIL NU	MRER OF PROJECT	E.J.	: EXPANSION JOINT	LB.	: POUND	RFG.	: ROOFING	YD.	: YARD
ET	WIDER OF FROMEOT	EL.	: ELEVATION	LTG.	: LIGHTING	RGH.	: ROUGH	· — ·	
EET: REFERS TO PROJECT	SHEET (X/XX)	EQ.	: EQUAL	LVR	: LOUVER	RM.	: ROOM		
LI. NEI ENG TO FROJECT	SHEET (MAS)	EQUIP.	: EQUIPMENT	MFR.	: MANUFACTURER	R.O.	: ROUGH OPENING		



MOTOROLA

8000 W. SUNRISE BLVD PLANTATION, FL 33322

PHONE: (954) 723-5000

BROWARD COUNTY-WEST LAKE PARK

1200 SHERIDAN STREET HOLLYWOOD, FL 33019

AMEC FOSTER WHEELER PROJECT No: 6166-17-0675

DRAWN: G. TRIANA

APPROVED: F.D. SHIVER

CHECKED: C. RULLIER

ISSUE DATE: 08-15-18




AMEC FOSTER WHEELER
ENVIRONMENT AND INFRASTRUCTURE, INC.
1075 BIG SHANTY DRIVE, N.W., SUITE 100
KENNESAW, GA 30144
PHONE: (770) 421-3400 FAX: (770) 421-3486

NO. DATE DESCRIPTION

SHEET No. & NAME

COVER

CS-000



8000 W. SUNRISE BLVD PLANTATION, FL 33322

PHONE: (954) 723-5000

BROWARD COUNTY-WEST LAKE PARK

1200 SHERIDAN STREET HOLLYWOOD, FL 33019

AMEC FOSTER WHEELER PROJECT No: 6166-17-0675

DRAWN: G. TRIANA

APPROVED: F.D. SHIVER

CHECKED: C. RULLIER

ISSUE DATE: 08-15-18



AMEC FOSTER WHEELER
ENVIRONMENT AND INFRASTRUCTURE, INC.
1075 BIG SHANTY DRIVE, N.W., SUITE 100
KENNESAW, GA 30144
PHONE: (770) 421-3400 FAX: (770) 421-3486

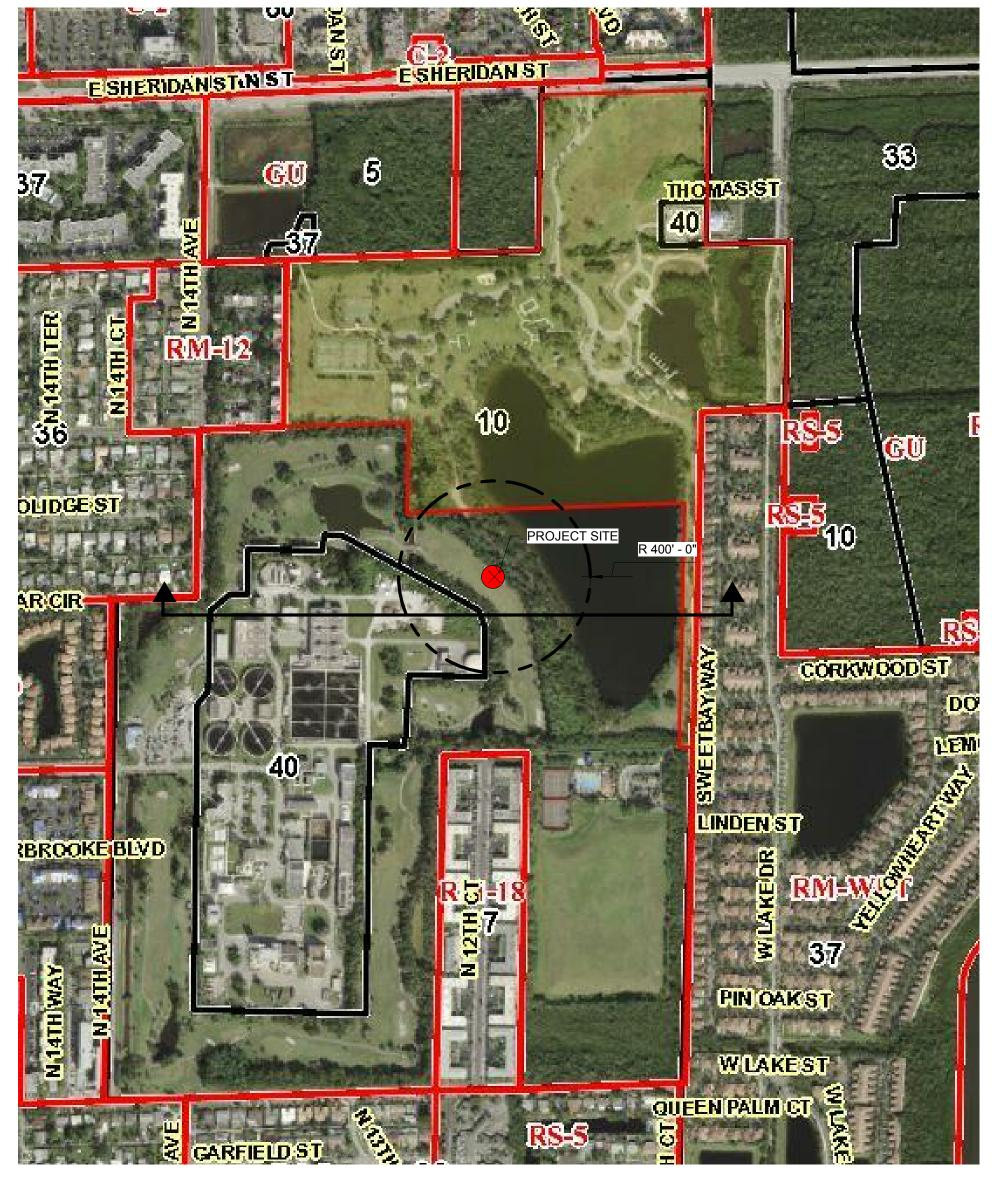
NO. DATE DESCRIPTION

SHEET No. & NAME


ENLARGED SITE PLAN

SP-001

A SITE SECTION LOOKING NORTH 1" = 100'-0"



1 SITE AREAL VIEW 1" = 400'-0"



MOTOROLA

8000 W. SUNRISE BLVD PLANTATION, FL 33322

PHONE: (954) 723-5000

BROWARD COUNTY-WEST LAKE PARK

1200 SHERIDAN STREET HOLLYWOOD, FL 33019

AMEC FOSTER WHEELER PROJECT No: 6166-17-0675

DRAWN: G. TRIANA

APPROVED: F.D. SHIVER

CHECKED: C. RULLIER
ISSUE DATE: 08-15-18



foster wheeler

AMEC FOSTER WHEELER
ENVIRONMENT AND INFRASTRUCTURE, INC.
1075 BIG SHANTY DRIVE, N.W., SUITE 100
KENNESAW, GA 30144
PHONE: (770) 421-3400 FAX: (770) 421-3486

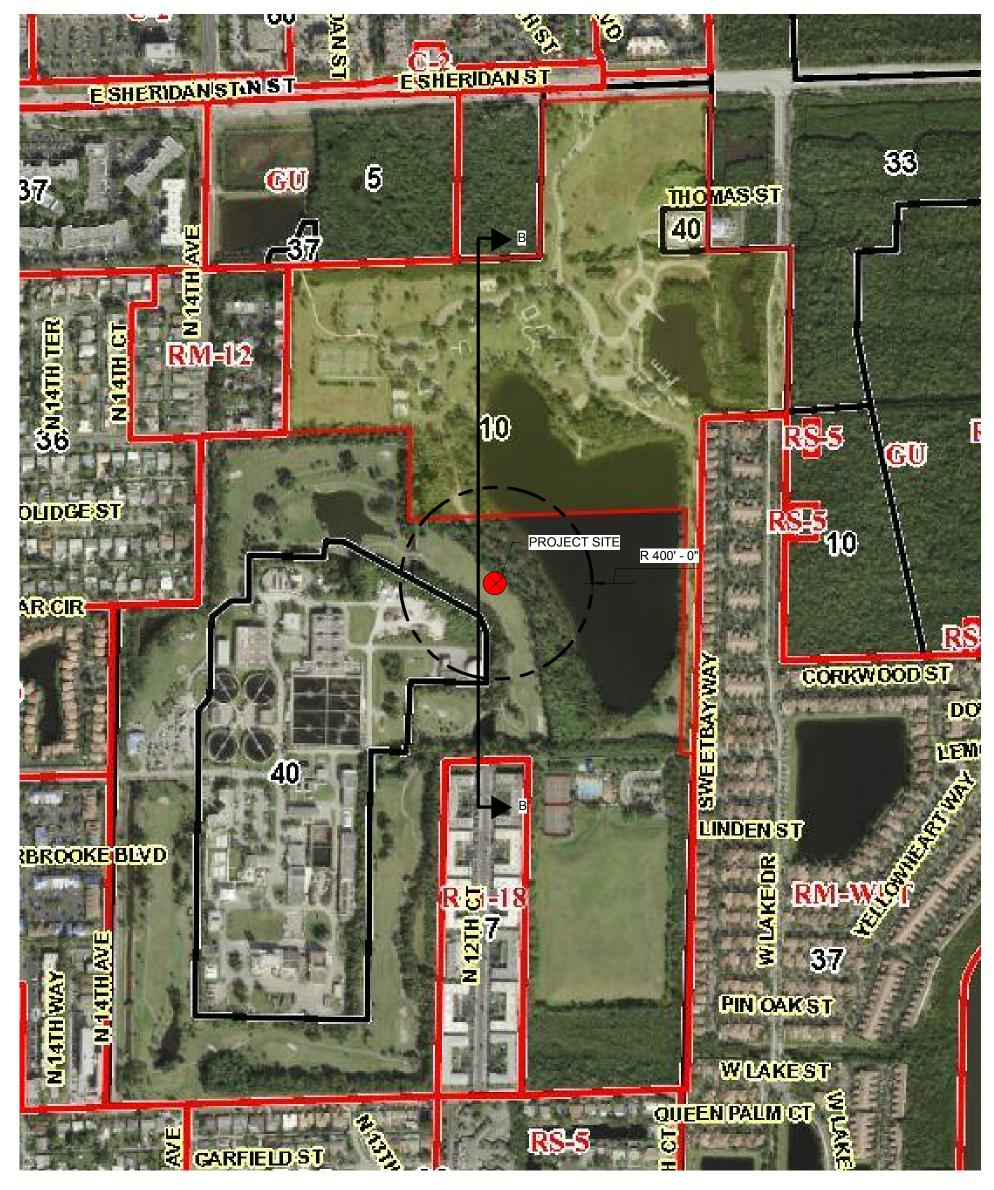
NO. DATE DESCRIPTION

SHEET No. & NAME


SITE SECTION

SP-002

B SITE SECTION LOOKING EAST 1" = 100'-0"



1 SITE AREAL VIEW. 1" = 400'-0"



MOTOROLA

8000 W. SUNRISE BLVD PLANTATION, FL 33322

PHONE: (954) 723-5000

BROWARD COUNTY-WEST LAKE PARK

1200 SHERIDAN STREET HOLLYWOOD, FL 33019

AMEC FOSTER WHEELER PROJECT No: 6166-17-0675

DRAWN: G. TRIANA

APPROVED: F.D. SHIVER

CHECKED: C. RULLIER
ISSUE DATE: 08-15-18



foster wheeler

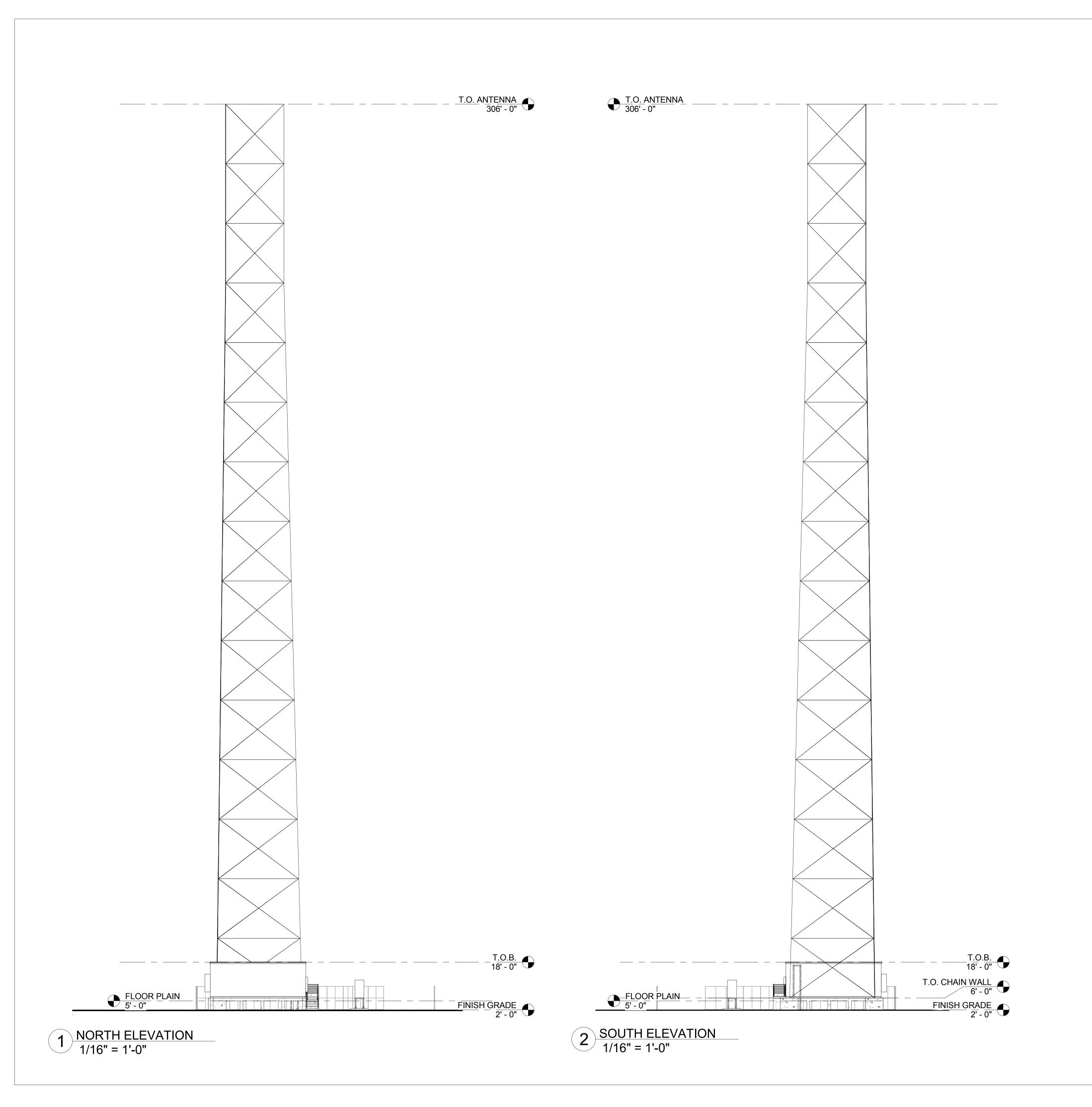
AMEC FOSTER WHEELER
ENVIRONMENT AND INFRASTRUCTURE, INC.
1075 BIG SHANTY DRIVE, N.W., SUITE 100
KENNESAW, GA 30144
PHONE: (770) 421-3400 FAX: (770) 421-3486

NO. DATE DESCRIPTION

SHEET No. & NAME

SITE SECTION

SP-003





8000 W. SUNRISE BLVD PLANTATION, FL 33322

PHONE: (954) 723-5000

BROWARD COUNTY-WEST LAKE PARK


1200 SHERIDAN STREET HOLLYWOOD, FL 33019

AMEC FOSTER WHEELER PROJECT No: 6166-17-0675

DRAWN: G. TRIANA

APPROVED: F.D. SHIVER

CHECKED: C. RULLIER ISSUE DATE: 08-15-18

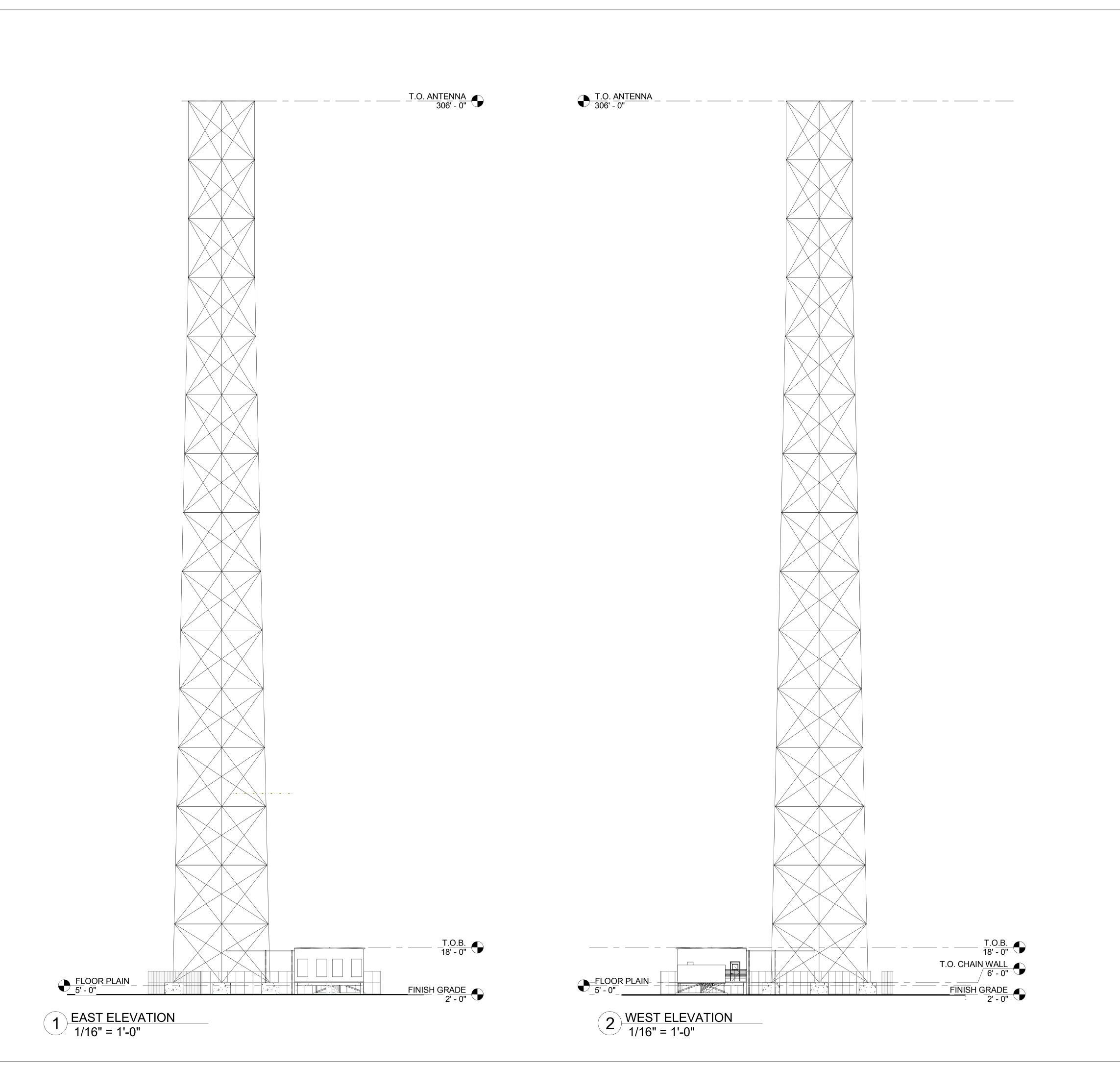



AMEC FOSTER WHEELER
ENVIRONMENT AND INFRASTRUCTURE, INC. 1075 BIG SHANTY DRIVE, N.W., SUITE 100 KENNESAW, GA 30144 PHONE: (770) 421-3400 FAX: (770) 421-3486

NO. DESCRIPTION

SHEET No. & NAME

ELEVATIONS





8000 W. SUNRISE BLVD PLANTATION, FL 33322

PHONE: (954) 723-5000

BROWARD COUNTY-WEST LAKE PARK


1200 SHERIDAN STREET HOLLYWOOD, FL 33019

AMEC FOSTER WHEELER PROJECT No: 6166-17-0675

DRAWN: G. TRIANA

APPROVED: F.D. SHIVER

CHECKED: C. RULLIER
ISSUE DATE: 08-15-18



foster wheeler


AMEC FOSTER WHEELER
ENVIRONMENT AND INFRASTRUCTURE, INC.
1075 BIG SHANTY DRIVE, N.W., SUITE 100
KENNESAW, GA 30144
PHONE: (770) 421-3400 FAX: (770) 421-3486

NO. DATE DESCRIPTION

SHEET No. & NAME

ELEVATIONS

1 NORTH ELEVATION ENLARGED 1/4" = 1'-0"



MOTOROLA

8000 W. SUNRISE BLVD PLANTATION, FL 33322

PHONE: (954) 723-5000

BROWARD COUNTY-WEST LAKE PARK

1200 SHERIDAN STREET HOLLYWOOD, FL 33019

AMEC FOSTER WHEELER PROJECT No: 6166-17-0675

DRAWN: G. TRIANA

APPROVED: F.D. SHIVER

CHECKED: C. RULLIER
ISSUE DATE: 08-15-18




AMEC FOSTER WHEELER
ENVIRONMENT AND INFRASTRUCTURE, INC.
1075 BIG SHANTY DRIVE, N.W., SUITE 100
KENNESAW, GA 30144
PHONE: (770) 421-3400 FAX: (770) 421-3486

NO. DATE DESCRIPTION

SHEET No. & NAME

NORTH ELEVATION

1 SOUTH ELEVATION ENLARGED 1/4" = 1'-0"



MOTOROLA

8000 W. SUNRISE BLVD PLANTATION, FL 33322

PHONE: (954) 723-5000

BROWARD COUNTY-WEST LAKE PARK

1200 SHERIDAN STREET HOLLYWOOD, FL 33019

AMEC FOSTER WHEELER PROJECT No: 6166-17-0675

DRAWN: G. TRIANA

APPROVED: F.D. SHIVER

CHECKED: C. RULLIER
ISSUE DATE: 08-15-18




foster wheeler

AMEC FOSTER WHEELER
ENVIRONMENT AND INFRASTRUCTURE, INC.
1075 BIG SHANTY DRIVE, N.W., SUITE 100
KENNESAW, GA 30144
PHONE: (770) 421-3400 FAX: (770) 421-3486

NO. DATE DESCRIPTION

SHEET No. & NAME

SOUTH ELEVATION



8000 W. SUNRISE BLVD PLANTATION, FL 33322

PHONE: (954) 723-5000

BROWARD COUNTY-WEST LAKE PARK

1200 SHERIDAN STREET HOLLYWOOD, FL 33019

AMEC FOSTER WHEELER PROJECT No: 6166-17-0675

DRAWN: G. TRIANA

APPROVED: F.D. SHIVER

CHECKED: C. RULLIER
ISSUE DATE: 08-15-18



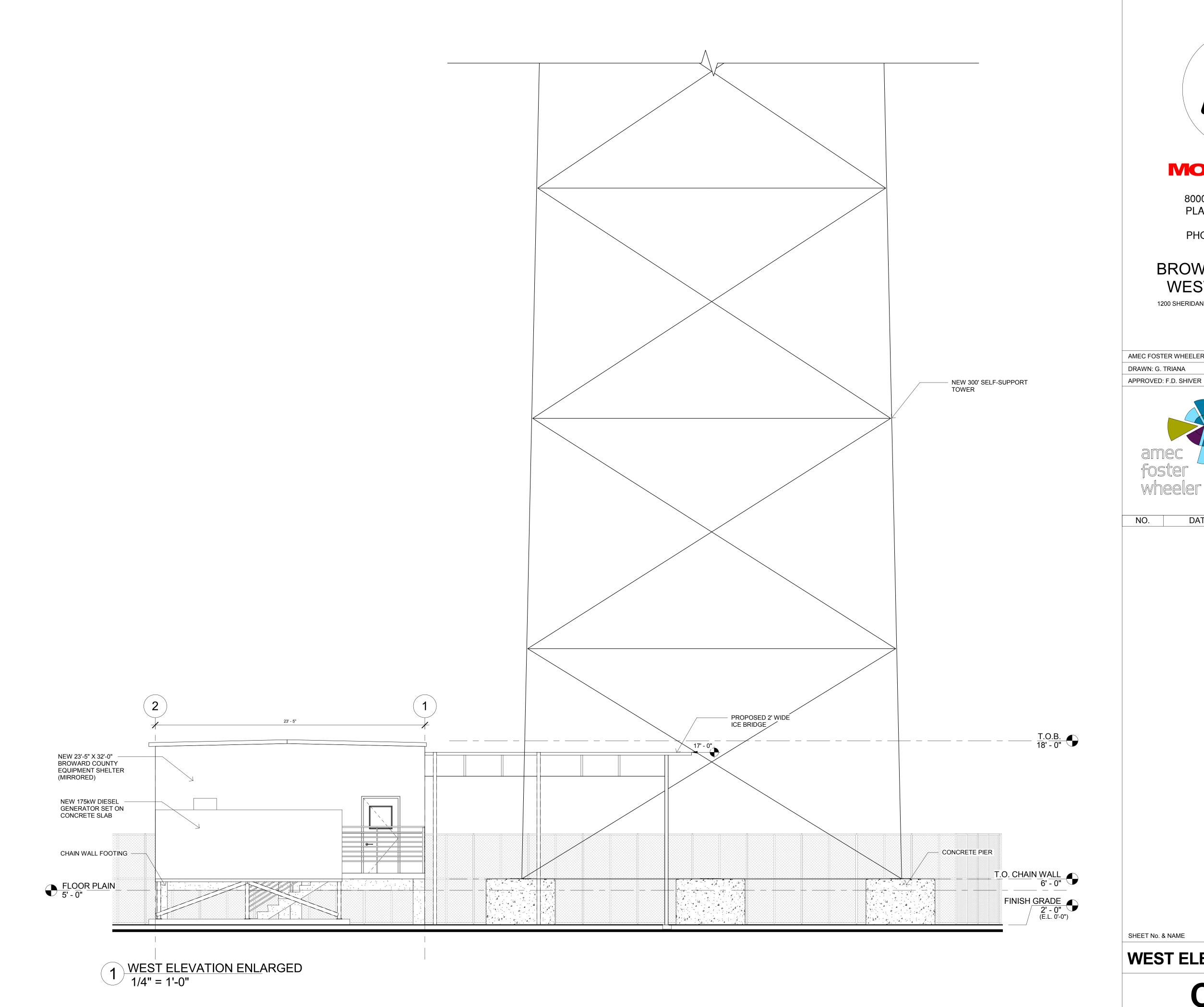
foster wheeler


AMEC FOSTER WHEELER
ENVIRONMENT AND INFRASTRUCTURE, INC.
1075 BIG SHANTY DRIVE, N.W., SUITE 100
KENNESAW, GA 30144
PHONE: (770) 421-3400 FAX: (770) 421-3486

NO. DATE DESCRIPTION

SHEET No. & NAME

EAST ELEVATION





8000 W. SUNRISE BLVD PLANTATION, FL 33322

PHONE: (954) 723-5000


BROWARD COUNTY-WEST LAKE PARK

1200 SHERIDAN STREET HOLLYWOOD, FL 33019

AMEC FOSTER WHEELER PROJECT No: 6166-17-0675

DRAWN: G. TRIANA

CHECKED: C. RULLIER ISSUE DATE: 08-15-18



AMEC FOSTER WHEELER
ENVIRONMENT AND INFRASTRUCTURE, INC.
1075 BIG SHANTY DRIVE, N.W., SUITE 100
KENNESAW, GA 30144
PHONE: (770) 421-3400 FAX: (770) 421-3486

DESCRIPTION DATE

WEST ELEVATION