

CITY OF HOLLYWOOD, FLORIDA **DEPARTMENT OF DEVELOPMENT SERVICES** PLANNING DIVISION

DATE:

March 9, 2017

FILE: 16-DPVZ-72

TO:

Planning and Development Board / Local Planning Agency

VIA:

Leslie A. Del Monte, Planning Manager \

FROM:

Alexandra Carcamo, Principal Planner

SUBJECT:

Liberia Economic and Social Development Association, request a rezoning from Single Family (RS-6) to Low Density Multiple Family (RM-9) for property generally located north

of Evans Street and west of 22nd Avenue; Crispus Commons B Parcel A.

REQUEST

A rezoning from Single Family (RS-6) to Low Density Multiple Family (RM-9).

RECOMMENDATION

Staff recommends the Planning and Development Board, acting as the Local Planning Agency, forward this petition (16-DPVZ-72) to the City Commission with a recommendation of approval.

REQUEST

The Applicant request is for a change in zoning designation from Single Family (RS-6) to Low Density Multiple Family (RM-9). The requested change in zoning results in allowing the land owner to maximize the use of their property. While the Land Use is Low/Medium Residential, which allows for six to ten units per acre; the Zoning of the property is currently single family. Although the Single Family Zoning is consistent in terms of residential development, it is not the highest and best typology for this community. The Comprehensive Plan states to "Maintain the City of Hollywood Zoning Maps and Zoning and Land Development Regulations that provide for compatibility of adjacent land uses by rezoning or strengthening buffering requirements between land uses." The request to change the zoning designation from Single Family (RS-6) to Low Density Multiple Family (RM-9) will bring it closer to compliance with the Land Use and Zoning Map as stated in the Comprehensive Plan.

The property is located north of Evans Street and west of 22nd Avenue. Surrounding uses include residential, vacant land, and commercial fronting Stirling Road. While commercial uses are appropriate along Stirling Road, properties directly to the south include residential uses which help support the business community along the corridor. The requested zoning designation allows for up to 9 units per acre: the site is approximately 1.62 acres. Therefore, a maximum of 15 units would be allowed on the entire site. (Density Calculation: 1.62 acres $\times 9 = 14.58$ units per acre).

Attached are Schematic Plans for reference; the Planning and Development Board and the City Commission should not base their decisions on the Schematic Plans. Specific District Regulations, such as building height, setbacks, etc. will be addressed during Site Plan Review.

SITE INFORMATION

Owner/Applicant: Liberia Economic and Social Development

Address/Location: Generally located north of Evans Street and west of 22nd Ave, Crispus

Commons B Parcel A.

Gross Area of Property: 70,652 Sq. Ft. (1.62 acres)
Net Area of Property: 53,996 Sq. Ft. (1.24 acres)
Land Use: Low Medium Residential
Single Family (RS-6)

Existing Use of Land: Vacant

ADJACENT LAND USE

North: City of Dania Beach
South: Community Facility
East City of Dania Beach
West: Low Medium Residential

ADJACENT ZONING

North: City of Dania Beach
South: Government Use (GU)
East: City of Dania Beach
West: Government Use (GU)

CONSISTENCY WITH THE COMPREHENSIVE PLAN

The request for rezoning is located in the Low/Medium Residential Land Use area. The goal of the Land Use Element is to "promote a distribution of land uses that will enhance and improve the residential, business, resort, and natural communities while allowing land owners to maximize the use of their property." The request to rezone is consistent with the Comprehensive Plan, based upon the following Goals, Objectives, and Policies:

Policy 4.5: Maintain the City of Hollywood Zoning Map and Zoning and Development Regulations

that provide for compatibility of adjacent land uses by rezoning or strengthening buffering

requirements between land uses.

Policy 4.9: Place a priority on protecting, preserving and enhancing residential neighborhoods. While

incorporating the unique characteristics of redevelopment areas (CWMP Policy CW.15

CW.19)

Rezoning achieves the Goals and Objectives outlined in the Land Use Element by allowing the applicant to develop an underutilized parcel and improve conditions in the area. The site is currently vacant and is located in an area conducive to the proposed use. Surrounding uses include residential, vacant land, and commercial fronting Stirling Road. Should the property be granted the request for rezoning, it is the applicant's intent to construct a twelve unit residential development compatible with the adjacent properties.

CONSISTENCY WITH THE CITY-WIDE MASTER PLAN

The site is located in Sub-Area 3, East Central Hollywood, defined by Dixie Highway to the east, Stirling Road to the north, Pembroke Road to the south and I-95 to the west. This area includes the residential neighborhoods of Liberia/Oakwood Hills, North Central and South Central.

The City-Wide Master Plan places a priority on protecting, preserving and enhancing residential neighborhoods. The City-Wide Master Plan addresses the need for strict design controls to maintain the

individual character of each neighborhood. The proposed request is consistent with the City-Wide Master Plan based upon the following policies:

Guiding Principle: Promote the highest and best use of land in each sector of the City without compromising the goals of the surrounding community.

Policy 3.37: Implement revitalization strategies in Liberia to provide improved housing stock.

Policy CW.15: Place a priority on protecting, preserving and enhancing residential neighborhoods.

Policy CW.44: Foster economic development through creative land use, zoning and development regulations, City services and City policies.

Granting the request for rezoning will allow for the highest and best use of the property. The proposed zoning designation will allow for the construction of residential uses which will help to increase the housing stock in the City and assist in supporting the adjacent business community near Stirling Road.

SUMMARY OF FINDINGS

Analysis of Criteria and Findings for Rezoning as stated in the City of Hollywood Zoning and Land Development Regulations, Article 5.

That the petition for a change of zoning district will not result in spot zoning or CRITERIA 1: contract zoning.

The proposed change will not result in spot zoning – the existing land use for the property ANALYSIS:

is Low/Medium Residential; therefore, the request for change in zoning designation will maintain consistency between the land use and zoning. Also, changing the zoning to Low Density Multiple family will create a well-placed transition between the commercial uses

along Striling Road and the single family homes.

FINDING: Consistent

CRITERIA 2: That the proposed change is consistent with, and in furtherance of, the Goals,

Objectives and Policies of the City's Comprehensive Plan.

ANALYSIS: The Comprehensive Plan states to "Maintain the City of Hollywood Zoning Maps and

> Zoning and Land Development Regulations that provide for compatibility of adjacent land uses by rezoning or strengthening buffering requirements between land uses." The requested change in zoning results in allowing the land owner to maximize the use of their property. While the Land Use is Low/Medium Residential, which allows for six to ten units per acre: Zoning of the property is currently for single family. The request to change the zoning designation from Single Family (RS-6) to Low Density Multiple Family (RM-9) will bring it closer to compliance with the Land Use and Zoning Map as stated in the

Comprehensive Plan.

FINDING: Consistent

CRITERIA 3: That conditions have substantially changed from the date the present zoning district classification was placed on the property, which make the passage of the

proposed change necessary.

The property is generally located north of Evans Street and west of 22nd Avenue. ANALYSIS:

Surrounding uses include residential, vacant land, and commercial fronting Stirling Road. While commercial uses are appropriate along Stirling Road, properties directly to the south include residential uses which help support the business community along the

corridor. The applicant intends to construct a twelve unit residential development compatible with the adjacent properties and a well-placed transition between the existing commercial uses and the single family homes.

FINDING: Consistent

CRITERIA 4: The proposed change will not adversely influence living conditions in the neighborhood.

ANALYSIS: As the surrounding neighborhood includes residential uses, vacant land, and commercial

fronting Stirling Road, the proposed change will not adversely influence living conditions in the neighborhood. It will however, increase the housing stock and improve the neighborhood. It is the applicant's intent to construct a twelve unit residential

development on the property if the zoning change is granted.

FINDING: Consistent

CRITERIA 5: That the proposed change is compatible with the development(s) within the same

district/neighborhood.

ANALYSIS: The property is generally located north of Evans Street and west of 22nd Avenue.

Surrounding uses include residential uses, vacant land, and commercial fronting Stirling Road. The proposed change will allow for additional residential which is compatible with

existing uses and will help support the business community along Stirling Road.

FINDING: Consistent

Based on the findings generated from the change of zoning criteria analysis, the application for change of zoning from Single Family (RS-6) to Low Density Multiple Family (RM-9) is consistent with all of the five (5) criteria listed in Article 5 of the Zoning and Land Development Regulations.


ATTACHMENTS

ATTACHMENT A: Application Package
ATTACHMENT B: Land Use and Zoning Map

ATTACHMENT C: Zoning and Land development Regulations for Single Family (RS-6).

ATTACHMENT D: Zoning and Land Development Regulations for Low Density Multiple Family (RM-9).

ATTACHMENT E: Schematic Plans



DEPARTMENT OF PLANNING



2600 Hollywood Boulevard Room 315 Hollywood, FL 33022

File No	(internal use only):	
1 110 110.	(IIII CITIAL USC OTTY)	

GENERAL APPLICATION



Tel: (954) 921-3471 Fax: (954) 921-3347

This application must be completed in full and submitted with all documents to be placed on a Board or Committee's agenda.

The applicant is responsible for obtaining the appropriate checklist for each type of application.

Applicant(s) or their authorized legal agent must be present at all Board or Committee meetings.

At least one set of the submitted plans for each application must be signed and sealed (i.e. Architect or Engineer).

Documents and forms can be accessed on the City's website

http://www.hollywoodfl.org/ DocumentCenter/Home/ View/21



APPLICATION TYPE (CHECK ONE):	:
☐ Technical Advisory Committee	☐ Historic Preservation Board
☐ City Commission	☑ Planning and Development Board
Date of Application: January 10, 201	7
Location Address: North 22nd Avenue & E	Evans Street, Hollywood
Lot(s): All of Parcel "A" Block(s):	Subdivision: Crispus Commons
Folio Number(s): 5142-04-18-0080	
N-	_ Land Use Classification: Medium Residential
Existing Property Use: <u>Vacant</u>	Sq Ft/Number of Units: <u>53,996 Sq. Ft.</u>
	P () Yes ⋈ No If yes, attach a copy of violation.
Has this property been presented to the City Number(s) and Resolution(s): R-2016-214	before? If yes, check al that apply and provide File
☐ Economic Roundtable ☐ Technical Adv	visory Committee
☑ City Commission ☐ Planning and	Development
Explanation of Request: To Development	t 12 Townhouse units
Number of units/rooms: <u>12 Townhouse</u>	es Sq Ft: <u>Average size 1547.88 sq.ft</u>
Value of Improvement: \$1,600,000.00	Estimated Date of Completion: Unkown at this time
Will Project be Phased? () Yes ⊗No	If Phased, Estimated Completion of Each Phase
NA	
Name of Current Property Owner: Liber	ia Economic and Social Development
Address of Property Owner: 3220 N 24th A	
Telephone: <u>954-924-3635</u> Fax: <u>954-92</u>	24-3637 Email Address: h.graham38@yahoo.cor
	(circle one): Broward Alliance for Neighborhood Developm
Address: 690 NE 13th Street, Suite #104, Fo	
Fax: <u>954-581-9881</u> Email Address:	bdeese@bandflorida.org
Date of Purchase: August 6, 2008 Is there a	an option to purchase the Property? Yes () No (ズ
If Yes, Attach Copy of the Contract.	
List Anyone Else Who Should Receive Notic	e of the Hearing: <u>Kemissa Colin</u>
Broward Alliance for Neighborhood Dew	ddress: 690 NE 13th Street, Suite 104 Fort Laude Email Address: _kcolin@bandflorida.org

DEPARTMENT OF PLANNING



2600 Hollywood Boulevard Room 315 Hollywood, FL 33022

GENERAL APPLICATION

CERTIFICATION OF COMPLIANCE WITH APPLICABLE REGULATIONS

The applicant/owner(s) signature certifies that he/she has been made aware of the criteria, regulations and guidelines applicable to the request. This information can be obtained in Room 315 of City Hall or on our website at www.hollywoodfl.org. The owner(s) further certifies that when required by applicable law, including but not limited to the City's Zoning and Land Development Regulations, they will post the site with a sign provided by the Office of Planning and Development Services. The owner(s) will photograph the sign the day of posting and submit photographs to the Office of Planning and Development Services as required by applicable law. Failure to post the sign will result in violation of State and Municipal Notification Requirements and Laws.

(I)(We) certify that (I) (we) understand and will comply with the provisions and regulations of the City's Zoning and Land Development

Regulations, Design Guidelines, Design Guidelines for Historic Properties and City's Comprehensive Plan as they apply to this project. (I)(We) further certify that the above statements and drawings made on any paper or plans submitted herewith are true to the best of (my)(our) knowledge. (I)(We) understand that the application and attachments become part of the official public records of the City and are not returnable. Signature of Current Owner: Newy Maham PRINT NAME: Henry Graham Signature of Consultant/Representative: PRINT NAME: Bonnye Deese Date: Date: NA Signature of Tenant: None Date: NA PRINT NAME: **CURRENT OWNER POWER OF ATTORNEY** I am the current owner of the described real property and that I am aware of the nature and effect the request for (project description)______ to my property, which is hereby made by me or I am hereby authorizing (name of the representative) to be my legal representative before the _____(Board and/or Committee) relative to all matters concerning this application. Sworn to and subscribed before me SIGNATURE OF CURRENT OWNER this _____ day of _____ Notary Public State of Florida **PRINT NAME**

My Commission Expires: (Check One) Personally known to me; OR ______

Legal Description

The North one-third (N 1/3) of the following parcel: The East one-half (E 1/2) of the Southeast one-quarter (SE 1/4) of the Northeast one-quarter (NE 1/4), less the North 192 feet, the South 25 feet and less the East 35 fee thereof, Section 4, Township 51 South, Range 42 East, Broward County, Florida; AND

The North 192 feet of the East one-half (E ½) of the Southeast one-quarter (SE ¼) of the Northeast one-quarter (NE ¼) of the Northeast one-quarter (NE ¼), less the East 35 feet thereof, Section 4, Township 51 South, Range 42 East, Broward County, Florida.

Said land situate, lying and being in the City of Hollywood, Broward County, Florida, and containing 106,730 square feet or 2.4502 Acres more or less.

PROJECT FACT SHEET - CRISPUS COMMONS II

Project Description: Townhomes | 3 bedroom/2.5 Baths | 1 Car Garage 1,400 - 1600 Sq. Feet

The project will involve the new construction of 12 townhome units in 6 buildings in the City of Hollywood.

Sales Price: Starting at \$185,000

Amenities: Basics include ceramic tile floors, Energy Saver Appliances: range and microwave, refrigerator, central air and heat, back yard, private entry, room to park 2 cars

Requirements: Must be pre- qualified by a lender and attend an orientation. The Orientation is being held at BAND's office from 6-7. Dates to be determined.

All participants must bring a copy of the pre-qualification and a recent paystub to attend the orientation.

Deposit: All interested buyers must deposit a minimum \$500 to be held in

escrow.



Broward Alliance for Neighborhood Development 690 NE 13th Street, Suite 104, Fort Lauderdale, Florida 33304 Phone: (954) 581-9899 Fax: (954) 581-9881

January 12, 2017

Ms. Alexandra Carcamo Principal Planner City of Hollywood 2600 Hollywood Blvd, Suite 315 Hollywood, FL 33020

Re: Crispus Commons Phase II - Rezoning Application

Dear Ms. Carcamo,

The Broward Alliance for Neighborhood Development is submitting a request for the rezoning of property located at 2201 Evans Street, also known as Crispus Commons Phase II. The organization's intent is to obtain all necessary approvals to develop a 12-unit townhouse community on the vacant parcel. Although we have satisfied all the City's preliminary design reviews, the site's current RS-6 zoning designation does not meet the requirements to move forward with the project as proposed. This letter serves as a petition to the City's Planning and Development Board, to review our requested zoning change from RS-6 to RM-9 at the March 9th meeting.

The organization certifies that the proposed development is consistent with the following criteria found in Article 5 of the Zoning and Land Development Regulations:

- a) The proposed site development will not result in spot zoning. Liberia is primarily a residential community consisting of single family homes, townhomes, and duplexes. A change from RS-6 to RM-9 does not present a significant change in the density per acre between these building types.
- b) The note on the original plat has been amended and the changes were approved by both the City and County Commissions. It is therefore deemed consistent with, and in furtherance of the Goals, Objectives and Policies of the City's Comprehensive Plan.
- d) The new project will appear to be a continuation of Crispus Commons Phase I (CCI), a single-family development located directly south of the site. Although the proposed development will be a 12-unit townhouse project, they are designed to resemble 6 single-family units with a similar color scheme and finish as CCI; therefore, making them compatible.
- e) The parcel on which Crispus Commons Phase I was developed is designated RS-6, which allows for 6 units per acre. Although the RM-9 zoning code allows for 9 units per acre, the proposed changes will not adversely affect the living conditions in the neighborhood.

Thank you for reviewing our application. If you have further questions, please do not hesitate to contact me via email at bdeese@bandflorida.org or via telephone at (954) 581-9899.

Sincerely

Bonnye Deese Executiver Director



Re: REQUEST FOR PRESENTATION

Sharon Williams <swilliams@bandflorida.org> To: Kemissa Colin < kcolin@bandflorida.org>

Tue, Jan 17, 2017 at 9:41 AM

Respectfully Yours,

Sharon Y. Williams

Director of Operations



Broward Alliance for Neighborhood Development

690 NE 13th Street, Suite 104

Fort Lauderdale, FL 33304

Phone: (954) 581-9899

Fax: (954) 581-9881

Email: swilliams@bandflorida.org





Please consider the environment before printing this email.

On Tue, Oct 25, 2016 at 4:30 PM, Sharon Williams <swilliams@bandflorida.org> wrote: Ms. Anderson

Liberia Economic and Social Development, under the direction of Mr. Henry Graham and the Broward Alliance for Neighborhood Development is proposing an affordable housing project in the Liberia neighborhood.

This project would involve new construction of 12 units of affordable housing on the vacant lot located at 2201 Evans Street, across the street from Crispus Commons Estates.

We are requesting your approval to make a presentation to the community regarding this homeownership project.

I am aware that your last meeting of the year is in November. When may we get on your agenda? I would be happy to discuss our plans with you prior to meeting with your members.

Respectfully Yours,

Sharon Y. Williams

Director of Operations



Broward Alliance for Neighborhood Development

690 NE 13th Street, Suite 104

Fort Lauderdale, FL 33304

Phone: (954) 581-9899

Fax: (954) 581-9881

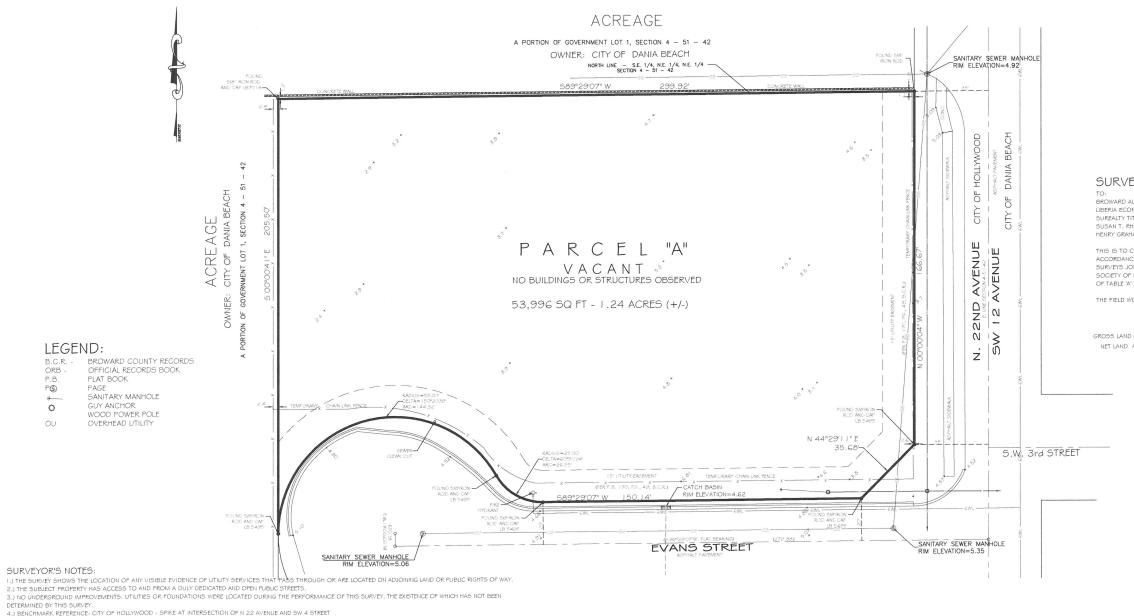
Email: swilliams@bandflorida.org





Please consider the environment before printing this email.

ALTAINSPS LAND TITLE SURVEY





LOCATION MAP (NOT TO SCALE)

SURVEYOR'S CERTIFICATE:

BROWARD ALLIANCE FOR NEIGHBORHOOD DEVELOPMENT. INC. LIBERIA ECONOMIC AND SOCIAL DEVELOPMENT, INC.
SURFALTY TITLE, INC.
SUSAN T. RHODES

THIS IS TO CERTIFY THAT THIS MAP OR PLAT AND THE SURVEY ON WHICH IT IS BASED WERE MADE IN ACCORDANCE WITH THE 2016 MINIMUM STANDARD DETAIL REQUIREMENTS FOR ALTANISES LAND TITLE SURVEYS JOINTLY ESTABLISHED AND ADOPTED BY AMERICAN LAND TITLE ASSOCIATION (ALTA) AND NATIONAL SOCIETY OF PROFESSIONAL SURVEYORS (NSPS) AND INCLUDES ITEMS 1, 2, 3, 4, 8, 11 (LIMITED), 13 AND 14

THE FIELD WORK WAS COMPLETED ON: OCTOBER 3, 2016

GROSS LAND AREA = 70.652 SQ. FT - 1.62 ACRES (+/-) NET LAND AREA = 53.996 SQ FT - 1,24 ACRES (+/-)

ENCUMBRANCE REPORT FILE NO. 2016-BANDCC DATED SEPT. 20, 2016 SUMMARY OF ENCUMBRANCES:

- I. TITLE OBTAINED BY WARRANTY DEED ORB 45613, PG. 1804, B.C.R.

 2. MORTGAGE - ORB 45613, PG. 1805, ORB 47295, PG. 1433

 ORB 48993, PG. 66.
 - - ORB 50120, PG. 1443 ORB 50997, PG. 1933
- 3. MORTGAGE ORB 45673, PG, 150,
- 4. NO JUDGEMENTS OR LIENS RECORDED 5. TAXES PAID FOR 2016 UNER FOLIO NO
- 514204-18-0080
 6. DECLARATION OF COVENANTS, CONDITIONS AND RESTRICTIONS, RECORDED
- JUNE 4, 2001 IN ORB 45673, PG. 155.
 7. 15 FOOT UTILITY EASEMENT THAT RUNS ALONG THE WEST, SOUTH AND EAST SIDES OF PARCEL A AS SHOWN ON THE PLAT OF CRISPUS COMMONS, PLAT BOOK 170, PG. 47. BROWARD COUNTY RECORDS.

NOTE: ALL OF THE ABOVE AFFECT THIS PROPERTY BUT ARE NOT GRAPHICALLY

DESCRIPTION:

ALL OF PARCEL 'A' OF "CRISPUS COMMONS", ACCORDING TO THE PLAT THEREOF, AS RECORDED IN PLAT BOOK 170, PAGE 49. OF THE PUBLIC RECORDS OF BROWARD COUNTY, FLORIDA. SAID LAND SITUATED, LYING AND BEING IN THE CITY OF HOLLYWOOD, BROWARD COUNTY, FLORIDA

ADDITIONAL NOTES. 1 THE LAND DESCRIPTION SHOWN HEREON WAS PROVIDED BY THE CLIENT. EASEMENTS AND RIGHTS-OF-WAY PER RECORD PLAT HAVE BEEN SHOWN HEREON. NO FURTHER SEARCH FOR MATTERS OF RECORD HAS BEEN MADE BY THIS FIRM. 2) THIS SURVEY IS PREPARED FOR THE SOLE AND EXCLUSIVE USE OF THE PARTIES AS SURVEYED FOR AND AS CERTIFIED TO AND SHALL NOT BE RELIED UPON BY ANY OTHER ENTITY OR INDIVIDUAL. 3) ELEVATIONS SHOWN HEREON ARE BASED ON NORTH AMERICAN VERTICAL DATUM OF 1986 NAVDRÓS. 4) NORTH ARROW RELATIVE TO ASSUMED NORTH ALONG THE CENTERLINE OF N. 22ND AVENUE. 5) ADDITIONS OR DELETIONS TO SURVEY MAPS OR REPORTS BY OTHER THAN THE SIGNING PARTY OR PARTIES IS PROHIBITED WITHOUT WRITTEN CONSISTING THE "SIGNING PARTY OR PARTIES IS PROHIBITED WITHOUT WRITTEN CONSISTING THE "SIGNING PARTY OR PARTIES IS PROHIBITED WITHOUT WRITTEN CONSISTING THE "SIGNING PARTY OR PARTIES IS PROHIBITED WITHOUT WRITTEN CONSISTING THE "SIGNING PARTY OR PARTIES IS PROHIBITED WITHOUT WRITTEN CONSISTING THE "SIGNING PARTY OR PARTIES IS PROHIBITED WITHOUT WRITTEN CONSISTING THE "SIGNING PARTY OR PARTIES IS PROHIBITED WITHOUT WRITTEN CONSISTING THE "SIGNING PARTY OR PARTIES IS PROHIBITED WITHOUT WRITTEN CONSISTING THE "SIGNING PARTY OR PARTIES IS PROHIBITED WITHOUT WRITTEN CONSISTING THE "SIGNING PARTY OR PARTIES IS PROHIBITED WITHOUT WRITTEN CONSISTING THE "SIGNING PARTY OR PARTIES IS PROHIBITED WITHOUT WRITTEN CONSISTING THE "SIGNING PARTY OR PARTIES IS PROHIBITED WITHOUT WRITTEN CONSISTING PARTY OR PARTIES AS THE "SIGNING PARTY OR P

ELEVATION = 5.00 (NORTH AMERICAN VERTICAL DATUM OF 1988 - NAVD88)
5.) THE SUBJECT PROPERTY LIES WITHIN SPECIAL FLOOD HAZARD AREA - ZONE AH - BASE FLOOD ELEV. = 6
FLOOD INSURANCE RATE MAP NO. 12011C0567 COMMUNITY NO. 125113 - CITY OF HOLLYWOOD

6.) BEARINGS SHOWN BASED ON THE PLAT OF CRISPUS COMMONS. BEING AN ASSUMED MERIDIAN OF NO0 0 04'51" W ALONG THE CENTERLINE OF NORTH 22AVENUE AND THE EAST LINE OF SECTION 4-51-42.

ALONG THE CENTERLINE OF NORTH 22AVENUE AND THE EAST LINE OF SECTION 4-51-42.


7.) THIS SURVEY REFLECTS OBSERVED EVIDENCE OF UTILITIES. HOWEVER, LACKING EXCAVATION, THE EXACT LOCATION OF UNDERGROUND FEATURES CANNOT BE ACCURATELY AND RELIABLY DEPICTED. WHERE ADDITIONAL OR MORE DETAILED INFORMATION IS REQUIRED. EXCAVATION OR A PRIVATE UTILITY LOCATE REQUEST MAY BE NECESSARY.

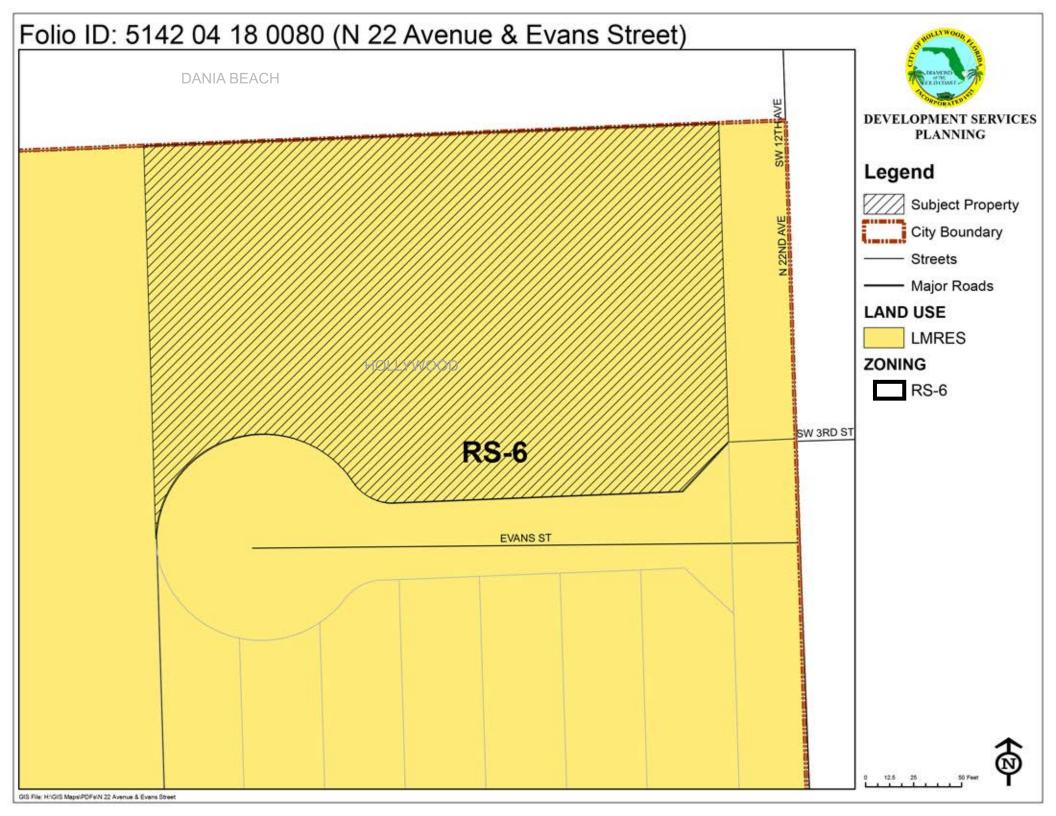
8.) NO WETLANDS WERE OBSERVED AND NO WETLAND MARKERS WERE SET BY QUALIFIED SPECIALIST.

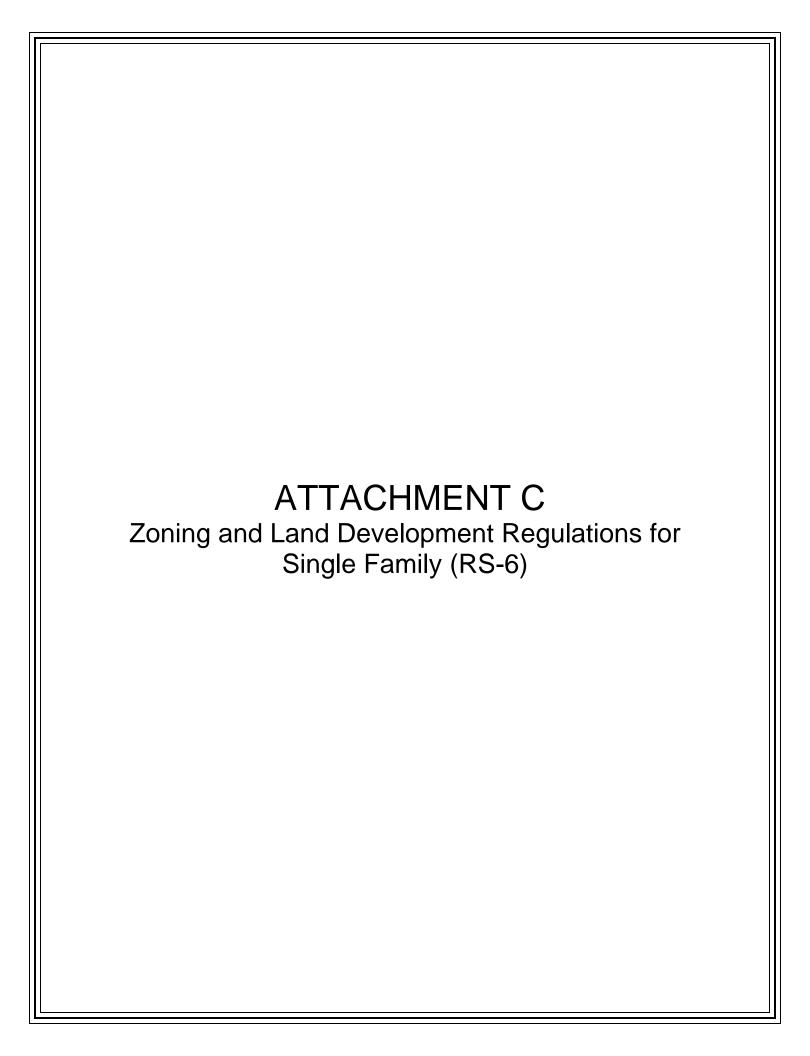
					1/1
FEMA FLOOD INSURANCE RATE MAP COMMUNITY	REVISION	DATE	BY	SKETCH OF	To the
CITY OF HOLLYWOOD NO.	UPDATE ALTA NSPS SURVEY	0/03/16	SKS	7/1/100	0
BROWARD COUNTY, FLORIDA 125113 PANEL FIRM BASE					SEELEY, FOR THE FIRM
NO. SUFFIX ZONE DATE ELEV.					AL SURVEYOR & MAPPER DISTRATION NO. 4574
0567 H AH 08/18/14 6				SCALE: I"= 20' FILE No.: PARCEL A CHECKED BY: SKS FLORIDA REC	SISTRATION NO. 4574
				NOT VALID WITHOUT THE SIGNATURE AND ORIGINAL RAISED SEAL OF THE FLORIDA LICENSED S	BURVEYOR AND MAPPER

GIBBS LAND SURVEYORS

2131 HOLLYWOOD BOULEVARD, SUITE 204 HOLLYWOOD, FL 33020 (954) 923-7666 LICENSED BUSINESS NO. 7018







Print

City of Hollywood Zoning and Land Development Regulations

§ 4.1 Single Family Districts.

A. Purpose and uses:

District Purpose	Main Permitted Uses	Special Exception	Accessory Uses
These districts are designed to protect the character of the single family neighborhoods.	Single family detached dwelling.	Educational facilities Places of worship, meeting halls and similar nonprofit uses and ham radio antennas (See Section 4.1.G).	Those uses customarily associated with single family homes (See Section 4.1.E).

B. Development Regulations:

1. Alterations and additions to existing structures shall be subject to review for consistency with the criteria listed below regarding the appearance and compatibility of the proposed construction with the site:

The design of the proposed construction shall be compatible with the original design and scale of the building. The structure may be redesigned, but in a manner which is consistent in design and material throughout. Appeal of a decision shall be to the Planning and Development Board.

- 2. New construction and additions: At least 20% of the required front yard area shall be sodded or landscaped pervious open space.
 - a. Landscape Requirements: See Article 9.

Min. Lot Area (sq.ft.)	Min. Lot Width* (ft.)	Min. Unit Size (1 story/2 story) (sq.ft.)	Max. Bldg. Height (ft.)	Required Parking Spaces
RS- 1 = 4000	RS- 1 = 40	RS- 1 = 800	30 feet, not to exceed 2 stories	2
RS-2 = 4800	RS-2 = 40	RS- $2 = 850/750$		Each parking space
RS-3 = 5000	RS-3 = 50	RS- 3 = 1300/1000		shall be 8.5 ft. wide;
RS-4 = 5800	RS-4 = 50	RS- 4 = 1650/1250		19 ft. deep & spaces may be tandem.
RS-5 = 6000	RS-5 = 50	RS- $5 = 1100/950$		Construction
RS-6 = 6000	RS-6 = 60	RS- 6 = 1000		materials as
RS-7 = 7500	RS-7 = 75	RS- 7 = 1000		

RS-8 = 10000	RS-8 = 100	RS- $8 = 1500$	
RS-9 = 15000	RS- $9 = 75$	RS- $9 = 1660/1250$	approved by City
RS-10 = 15000	RS-10 = 100	RS-10 = 2000/1650	Engineer.

^{*} Platted lots or lots of record as of April 6, 1994 are considered as legal non-conforming and may be developed consistent with these regulations.

C. Setback Requirements: Main Structure.

Front	Side/Interior	Side/Street	Rear
25 ft.; except lots in the Lakes Area-For lots with a lot line adjacent to a lake, setback is 80 ft.	The sum of the side yard setbacks shall be at least 25% of the lot width, but not to exceed 50 ft. with no side yard less than 7.5 ft.; except, platted and recorded lots of 50 ft. or less in width may have a 5 ft. setback (only applies to one story additions and new construction of one story buildings). Any construction in excess of one story must meet the 25% rule with a minimum 7.5 ft. setback.	15 ft.	15% of the lot depth; 15 ft. min. 50 ft. max.; except Lots in the Lakes Area - For lots with a lot line adjacent to a lake, setback is 25 ft.

D. Detached and Attached Parking Garages:

1. Minimum Size (clear dimension)

a. One Car Space Garage: 10.5 ft. wide by 19 ft. long

b. Two Car Space Garage: 21.0 ft. wide by 19 ft. long.

2. Setbacks: Front - 25 ft.

Sides - same as main permitted use

Rear - 20 ft.; except, for lots which are less than or equal to 100 ft., setback is 10 ft.

- E. Permitted accessory uses. Those uses which are customarily associated with single family homes, such as but not limited to: decks, swimming pools, spas, sheds, ornamental features and tennis courts (See § 4.23 for setbacks). The Director may approve other accessory uses if the Director finds that the proposed use is consistent with the following criteria:
 - 1. It is located on the same lot as the permitted use.
- 2. It shall be incidental and subordinate to and customarily associated with single family homes.
- 3. That the necessary safeguards are provided for the protection of surrounding property, persons and neighborhood values.

- 4. That the public health, safety, morals and general welfare of the community will not be adversely affected.
 - 5. It is consistent with the Comprehensive Plan and Neighborhood Plan if one exists.
- 6. In making the above determinations, the Director shall require the applicant to provide evidence that the proposed use meets the criteria. The Director may also require the applicant to provide planning reports, studies and other evidence to support the applicant's request. Appeal of the Director's decision is to the Planning and and Development Board as an appeal of an Administrative Decision.
- F. Cooking or kitchen facilities. No more than one set of cooking or kitchen facilities is permitted, except, the Director may approve an additional set of facilities if the applicant meets the following criteria:
- 1. The residence shall contain at least 3,600 sq. ft. of floor area, excluding the garage and accessory structures.
- 2. The arrangement of such facilities or conditions on the property shall not result or lend themselves to the creation of an apartment unit.
 - 3. No more than one electric or water meter shall be allowed on the property.
- 4. That portion of the residence having a second set of cooking facilities shall not be rented, nor have a doorway to the exterior.
- 5. A covenant, in a form approved by the City Attorney, shall be recorded in the public records of Broward County which sets forth the above conditions and/or any other restrictions that were associated with an approval. The covenant shall be recorded prior to the issuance of a building permit.
 - G. Special exceptions setback requirements.
 - 1. If the use is adjacent to a residential district:
 - a. Front: 50 ft.
 - b. Side: 25 ft.
 - c. Side facing a street: 15 ft.
 - d. Rear: 15% of lot depth.
 - 2. If the use is adjacent to a non-residential district:
 - a. Front: 25 ft.
 - b. Side and side facing a street: 20 ft.
 - c. Rear: 15% of lot depth.
 - H. Ely Boulevard Residential Overlay District.
- 1. Purpose and use. The purpose of this overlay district is to permit only single family and townhome development for properties located on the west side of North 22nd Avenue (Ely Boulevard) between Farragut and Forrest Streets and between Cody Street and Columbus Place

in the Liberia Subdivision pursuant to Plat Book 1, Page 34 and in the New Liberia Subdivision pursuant to Plat Book 6, Page 43 of the Public Records of Broward County, Florida; specifically defined as follows:

Lot(s): 2, 29, 30 Block: 4

Lot(s): 3-5, 45 - 48 Block: 5

Lot(s): 3-5, 44 - 48 Block: 6

Lot(s): 29, 30 Block: 9

Lot(s): 1, 2, 29, 30 Block: 10

Lot(s): 14, 15, 16, 17 Block: 35

Lot(s): 7, 8 Block: 32

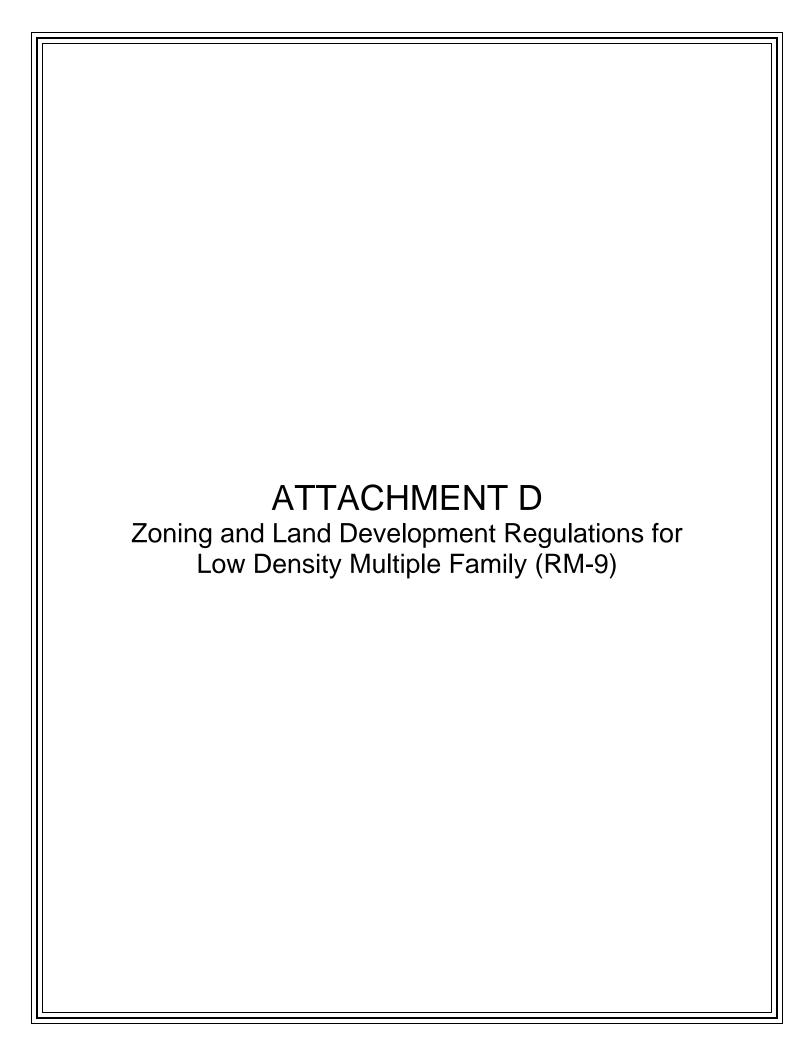
2. Development standards.

	Single-Family Homes Facing Ely Boulevard	Townhouses Must Face Ely Boulevard
Minimum lot area (sq. ft.)	3,750	7,500
Minimum lot width (ft.)	40	100
Minimum unit size (sq. ft.)	1,200	1,200
Maximum building height	30 feet, not to exceed 2 stories	30 feet, not to exceed 2 stories
Setback requirements		
Front	25 feet (for garage)	25 feet (for garage)
	15 feet (principal structure)	15 feet (principal structure)
Side	7.5 feet (adjacent to alley)	10 feet (adjacent to alley)
	5 feet (interior)	10 feet (building separation)
Side (street)	15 feet	15 feet
Rear	15 feet	15 feet

Density	1 dwelling unit per platted lot	As permitted by the land use plan.

^{*} All other requirements of the RS-1 Zoning District continue to apply.

 $(Ord.\ O-94-14,\ passed\ 4-16-94;\ Am.\ Ord.\ O-2001-16,\ passed\ 5-16-2001;\ Am.\ Ord.\ O-2003-39,\ passed\ 11-19-\ 2003;\ Am.\ Ord.\ O-2011-14,\ passed\ 5-4-11;\ Am.\ Ord.\ O-2012-05,\ passed\ 3-7-12)$



Print

City of Hollywood Zoning and Land Development Regulations

§ 4.2 Multiple Family Districts.

A. Purpose and uses.

District Purpose	Main Permitted Uses	Special Exceptions	Accessory Uses
These districts are designed to provide standards for the development and maintenance of multiple family residential buildings and hotels, where such uses are permitted (See no. 2 below).	See chart on next page.	Places of worship, meeting halls, social halls, institutional uses, day care facilities, commercial and non- commercial parking lots, and educational facilities. (See chart below)	Those uses which are customarily associated with one of the main permitted uses (See § 4.20).

	Main Permitted Uses							
District (Multiple Family MF)	Maximum Density, units per acre*	Single Family	Duplex	Town house	Apt. Bldg.	Hotel	Commercial	
(1) RM-9 (Low -Med MF)	9	Yes	Yes	Yes	Yes	No	No	
(2) RM-12 (Med MF)	12	Yes	Yes	Yes	Yes	No	No	
(3) RM-18 (Med-High MF)	18	Yes	Yes	Yes	Yes	No, except east of I-95 permitted.	No	
(4) RM-25 (High MF)	25 for Apt. Bldg.; 50 for Hotel, except if Comprehensive Plan land Use designation is Commercial**	Yes	Yes	Yes	Yes	Yes	No	
(5) BRT-25 (Beach Resort MF)	25 for Apt. Bldg. 50 for Hotel, except if Comprehensive Plan land Use designation is Commercial **	Yes	Yes	Yes	Yes	Yes	Special Exception for eating and drinking uses if east of AIA, otherwise they are a Permitted Use; pawn, thrift, consignment shops, psychic help uses, tattoo shops and office are prohibited; all other commercial uses are permitted.	

	Main Permitted Uses							
District (Multiple Family MF)	Maximum Density, units per acre*	Single Family	Duplex	Town house	Apt. Bldg.	Hotel	Commercial	

⁽⁶⁾ See § 4.2.D for RM-WET Multiple Family Wetlands District Regulations.

MF = Multiple Family

⁽⁷⁾ See § 4.2.E for NBDD North Beach Development District Regulations.

^{*} When residential uses are permitted, at least two units per platted lot are permitted regardless of the maximum permitted density.

^{**}Maximum density for parcels with Comprehensive Plan designation of General Business is outlined under "Permitted Uses in Areas Designated General Business" in Future Land Use Element of the Comprehensive Plan.

B. Development regulations.

					Minimum Unit Size (Sq. Ft.)				
District	Min. Lot Area (sq. ft.)*	Min. Lot Width* (ft.)	Max. Height (ft.)	Land- scape, open space**	Single Family (SF)	Duplex (Dup)	Townhse.	Apt.	Hotel
(1) RM-9	6000	60	2 stories not to exceed 30 ft.	40%	1000	500	800	500 Min 750 Avg	Not Allowed
(2) RM-12	6000	60	3 stories not to exceed 35 ft.	40%	1000	500	800	500 Min 750 Avg	Not Allowed
(3) RM-18	6000	60	4 stories not to exceed 45 ft., except if adjacent to sing. fam. district, then height 30 ft for first 100 ft of lot.	40%	1000	500	800	500 Min 750 Avg	Not Allowed
(4) RM-25	6000	60	Oceanfront - 80% of the distance from Erosion Control Line. Non- Oceanfront 65 ft or 6 stories. Development east of A-1-A, south of Harrison Street: no greater than 50 feet where there is already an existing high density multi-family residential project developed east of A-1-A and whose oceanfront views would otherwise be severely restricted and/or blocked by any such proposed development to be located east of the existing building and on the same block.	40%	1000	500	800	500 Min 750 Avg	15% of units 300-335; 85% of units 335+

					Minimum Unit Size (Sq. Ft.)				
District	Min. Lot Area (sq. ft.)*	Min. Lot Width* (ft.)	Max. Height (ft.)	Land- scape, open space**	Single Family (SF)	Duplex (Dup)	Townhse.	Apt.	Hotel
(5)BRT-25	6000	60	North of Tyler to Sherman Street - 50 feet. South of Harrison St 65 ft. and North of Balboa Street - 150 ft.	40%	1000	500	800	500 Min 750 Avg	15% of units 300-335; 85% of units 335+

⁽⁶⁾ See Section 4.2.D for RM-WET Wetlands District Regulations.

C. (1) Setback requirements main structure: RM-9, RM-12 and RM-18.

Front	Side/Interior	Side/Street	Rear
20 ft. for structures; 5	The sum of the side yard setbacks shall be at least 20% of the lot width, but not to		1 story bldg 20 ft.

⁽⁷⁾ See Section 4.2.E for NBDD North Beach Development District Regulations.

^{*} Platted lots or lots of record which contain less than the minimums are considered as legal non-conforming and may be developed consistent with these regulations.

^{**} Includes landscaped open space located at-grade or at higher elevations such as on pool decks, parking decks, roof decks and similar uses.

ft. for atgrade parking lots.	exceed 50 ft. with no side yard less than 7.5 ft.; except, platted and recorded lots of 50 ft. or less in width may have a 5 ft. setback. When an existing Building has a 5 ft. side yard setback, the setback of new construction may also be 5 ft. This applies to the linear or vertical extension of a	15 ft.; except at- grade lot 5 ft.	
	to the linear or vertical extension of a single story building.		

Cross-reference:

For parking lots, see § 4.22

(2) Setback requirements main structure: RM-25, BRT-25.

	Front	Side/Interior	Side/Street	Rear		
(1) Pedestal	25 ft.; except Retail uses shall provide 0 ft. setback.	The sum of the side yard setbacks shall be at least 25% of the lot width, but not to exceed 50 ft. with no side yard less than 10 ft., whichever is greater. Retail uses shall provide 0 ft. setback.	15 ft. minimum; except retail uses shall provide 0 ft. setback.	1 story bldg 20 ft. 2 story bldg. or higher - 15% of the lot depth; 20 ft. min. 50 ft. maximum.		
(2) Tower	25 ft. + 1 ft. increase for each ft. of height above 50 ft. Setback not to exceed 50 ft.	The required pedestal setback plus 20% of the height of the tower portion of the bldg. The total required tower setback shall not exceed 50 ft.	The required pedestal setback plus 15% of the height of the tower portion of the bldg. The total required tower setback shall not exceed 50 ft.	Oceanfront lots* - 25% of lot depth. Non-oceanfront lots - 15% of lot depth. No setback less than pedestal setback.		
(3) Setbacks are measured from the base building line pursuant to Article 3.						
(4) See § 4.2.D for RM-WET Multiple Family Wetlands District Regulations.						
		th Beach Developmen				
* Oceanfron	t Lots are propertion	es that have the erosio	n control line as a pr	operty line.		

- D. RM-WET Multiple Family Wetlands District.
 - 1. Purpose and uses:

Purpose	Permitted Uses	Special Exception	Prohibited Uses	Retail Uses
This district is designed to permit multiple family developments which are compatible with environmentally	Single Family, duplex, multiple family dwellings; attached or detached.	Height Applications to increase height up to 5 stories or 55 ft. may be granted if the Development Review Board finds that:	Any Use which is not listed as a Permitted Use.	Any Use allowed in C-1 District.
sensitive wetland areas as designated in the Comprehensive Plan Land Use Element.		a. The surrounding development will not be adversely affected by the additional height, and		Maximum retail floor area: 2% of site.
		b. The additional height shall result in an increase in open space and preservation of		Retail area must be approved as part of site plan

	environmentally sensitive lands.	by the City Commission.	
		i !	

Accessory uses:

- a. Recreational and maintenance uses that are customarily associated with the main permitted use and which are available for use by all residents of the development.
- b. Developments with 240 or more units: Service oriented uses such as convenience stores, personal grooming, etc. located entirely within the multiple family structures and designed to be used only by the residents of the building; no exterior signage is permitted (See Retail Uses above).
 - 2. Development standards:

Min. Site Area	Min. Lot	Maximum	Maximum	Max. Lot
	Width	Density	Height	Coverage
6500 sq. ft.; except any platted lot may be used for single family home.	None	14.7 units per acre	3 stories or 35 ft.	70% of the entire site

3. Setback Regulations:

- a. Front, side facing a street and distance between buildings: 20 ft. plus 10 ft. per story above the first.
- b. Interior side yard: 1 and 2 stories = 20 ft.

3 stories and above = 20 ft. + 5 ft. per floor for each floor above the second; except lots with area of 6500 sq. ft. or less, then setback is 5 ft.

c. Rear yard: 1 and 2 stories = 20 ft.

3 stories = 25 ft.

4 stories = 30 ft.

5 stories = 35 ft.

- d. Any yard adjacent to Single Family District: min. 25 ft.
- E. NBDD North Beach Development District (NBDD-DD and NBDD-CZ).
- 1. District purpose: to provide for and encourage appropriate residential, resort, hotel, motel, tourist uses (including ecotourism), and accessory uses within a coastal environment with unique natural, physical and man made features.
 - 2. District objectives:
- a. To provide for a development pattern and intensity that allows reasonable use of land considering the environmental resources and limitations that constrain development of the district;
- b. To ensure that public access, both physical and visual, to the beach and associated natural resources, is maintained or enhanced;
 - c. To ensure that the environmental quality of the area is maintained and is not degraded by potential development;
- d. To maintain or enhance the ocean, beach, dune and natural vegetation systems and to minimize any detrimental or adverse effects to these systems that might be occasioned by potential development;
- e. To encourage a desirable mix of development uses, types and intensities that are harmonious with each other and with the natural characteristics of the area;
 - f. To utilize land efficiently and to promote high quality design and development;
 - g. To provide for adequate open space areas; and
- h. To provide adequate transportation and circulation systems to meet the needs of the area, while preventing the overburdening of internal and through streets, including Highway A1A.
- 3. Establishment of zones: In order to achieve the above objectives and intent of the district, the NBDD is divided into two zones:
 - a. The North Beach Development District Development Zone (NBDD-DZ); and

- b. The North Beach Development District Control Zone (NBDD-CZ).
- 4. Transferable development rights. Any owner of property in the North Beach Development District Control Zone may, in lieu of developing their property, dedicate it to the city for maintenance as public open space in exchange for which the owner may sell or transfer their unused development rights to property in the North Beach Development District Development Zone; however, the minimum parcel size to be dedicated and for which development rights may be transferred shall be one lot. Unused development rights for purposes of transfer or sale will be computed according to the following:
- a. Property dedicated to the city for maintenance as public open space: 32.5 dwelling units per acre. In order to make use of this provision, the owner of property in the Control Zone must dedicate the property to the city in accordance with procedures and legal requirements designated by the City Attorney and on forms prescribed by the Attorney. All documents must be recorded with the Clerk of the Circuit Courts of Broward County, Florida;
- b. Development rights pursuant to this section shall be deemed to "run with the land"; shall survive condemnation by the city; and shall be transferable by the city or by private property owners. The City Commission shall formulate and adopt appropriate regulations to guide the implementation of this provision consistent with the language herein and the intent of this article; and
- c. Any owner of property in the Development Zone who is the recipient of transferred development rights, may thereafter develop his/her property at the maximum density permitted including the amount of acquired dwelling units. In all cases, however, the property owner in the Development Zone must conform with the development standards in this section.
- 5. Planned unit development. Any owner of property in excess of two acres, in the Development Zone only, may develop pursuant to the Planned Unit Development District (See § 4.16). Where any provision of these regulations imposes restrictions different from those imposed by the Planned Unit Development ordinance, whichever provisions are more restrictive or impose higher standards shall control. An application for Planned Unit Development in the development zone shall include all contiguous holdings of the applicant under the same ownership with an indication of the portion proposed to be subdivided, re-subdivided or developed immediately and that proposed for later phases of development. A general plan shall be submitted for all such contiguous land at the time of initial application. For the purpose of this section, land separated only by public right-of-way shall be deemed to be contiguous.

6. Control zone: Development standards.

Main Permitted Uses	Maximum Density	Special Exception	Accessory Uses	Prohibited Uses
Single-Family Dwelling	One Single- Family Dwelling per site.	None	Any Use that is customarily associated with	Any Use that is not listed as a Main
Bed and Breakfast Inn	Bed and Breakfast Inn - 32.5 units acre		the Main Permitted Use.	Permitted Use.

Minimum Lot Area	Minimum and Maximum Lot Area*	Maximum Bldg. Height
5800 sq. ft., or as platted	Minimum: 1 lot Maximum: 2 lots	33 ft. not to 3 stories

* Sites which are platted and developed prior to the effective date of this ordinance shall be considered as legal non-conforming.

Setback regulations.

Front	Rear	Side/Interior or facing a street or right-of-way
25 ft. (Surf Rd.)	15 ft min, 15% of lot depth whichever is greater	7.5 ft. The setback area shall provide an unobstructed view of the ocean.

Sites shall not exceed one platted lot. However, those sites which exceed one platted lot at the effective date of this ordinance shall be considered as legal non-conforming and may be developed in accordance with these regulations.

- 7. Development zone regulations.
 - A. Main permitted uses.

Main Permitted Use	Max. Density (units per acre)	Min./Max.L ot Area*,***	Min Floor Area (sq. ft.)	Maximum Height (ft.)**
Single Family Dwelling	1 dwelling unit per site	Minimum: 1 platted lot Maximum: 3 platted lots	1,000	33 ft. but not to exceed 3 stories
Multiple Family (Apt., Duplex, Townhouse)	18	Minimum: 1 platted lot Maximum: 3	Apt. 500 min. 750 avg. Duplex 500 Townhouse	33 ft. but not to exceed 3 stories
Hotel or Motel	32.5	Minimum: 1 platted lot	1,200 15% of units=300-335 sq. ft.	33 ft. but not to exceed 3 stories
Bed and Breakfast Inn		Maximum: 3 platted lots	85% of units=335+ sq. ft.	
Restaurant with frontage on the Intracoastal	N/A	Minimum: 1 platted lot Maximum: 3 platted lots	N/A	33 ft. but not to exceed 3 stories
Any combination of above	Combined density shall not exceed the prorated maximum density for each main permitted use	Minimum: 1 platted lot Maximum: 3 platted lots	Apt. 500 min. 750 avg. Duplex 500 Townhouse 1,400 Hotel Units: 15% of units=300-335 sq. ft. 85% of units= 335+ sq. ft.	33 ft. but not to exceed 3 stories
Lots facing A1A between Franklin and Cambridge: in addition to the above permitted uses may include parking garages with retail on the ground floor or retail with hotel or multiple family above	See above	Minimum: 1 platted lot Maximum: 4 platted lots	See above	33 ft. but not to exceed 3 stories

^{*} Developments may contain no more than 4 platted lots if the project is double fronted with no more than 2 platted lots on each street.

B. Accessory uses.

^{**} Note: See subsection (d) for existing height regulations

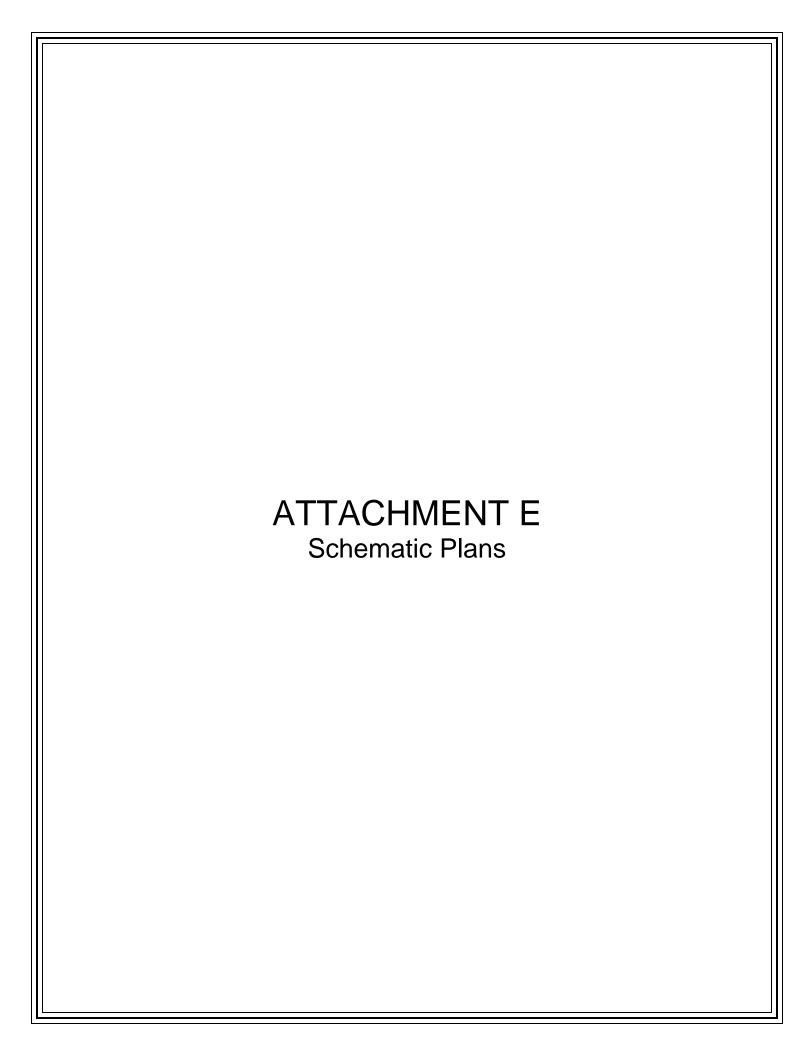
^{***} Sites which exceed the maximum set forth above at the effective date of this ordinance shall be considered as legal non-conforming and may be developed in accordance with these regulations.

- 1. Any use that is customarily associated with a Main Permitted Use.
- 2. Satellite parking lots and garages.
 - a. Permitted pursuant to regulations listed in § 4.22.
- b. May be located outside of the city, and have parking spaces that are counted towards the required parking for main permitted or accessory uses located in the NBDD. This exception is subject to (1) the approval of a shuttle plan by the Community Planning Director prior to the issuance of a building permit, occupational license, certificate of use or other governmental approval, whichever is required first during the permitting process; and (2) a covenant running with the land on forms approved by the City Attorney that unifies the use that requires the parking and the land on which it is located; or if the land is leased, a covenant recorded against the main permitted uses, or accessory use property placing future purchases on notice that some or all of the required parking is being provided through the subject lease.
- c. The design solution for garages shall utilize elements that are typically found in multiple family buildings, offices and hotel structures. These elements may include architectural treatments, such as but not be limited to, the placement of windows, screens, silhouettes, roofing materials (concrete tile, barrel tile, mansard or gabled roofs), and moldings defining the various levels. The landscape plan shall be designed to provide heavy screening of blank walls and unattractive areas of a site or building. A foundation planting shall be designed to create a landscaped separation between pavement and building walls and to consist of landscape vertical elements, transition shrubs and groundcovers. Pedestrian connections from the garages to the public sidewalk shall be landscaped.
 - d. Development regulations for parking lots and garages are listed in § 4.22.I.
 - C. Special exceptions: None.
- D. Sites that exceed the maximum number of lots and size requirements and which are owned by one entity prior to the effective date of this ordinance are considered as legal non-conforming with regard to lot size and number.
 - E. Setback regulations.

Number of Platted Lots	Front (ft.)	Each Side* (ft.)	Rear (ft.)
1 lot	25	5	15.0
2 lots	25	10	17.5
2 lots 25 3 lots or more 25		* add 5 ft. if facing a street ** For legal non-conforming lots as to the maximum number of lots, add 5 additional ft. at each side for every lot above 3 lots, however the total setback for any one side yard shall not exceed 30 ft. Sideyard setback areas along the intracoastal shall provide an unobstructed view of the water.	20.0

F. Visual Access to the Public Beach and Intracoastal waterway. Each development shall be designed to provide visual access through the property to the public beach and intracoastal waterway in the setback areas. Improvements, including but not limited to opaque fences, sheds and canopies shall not be placed in the setback areas in such a manner that prevents the visual access through the property to the beach or intracoastal waterway.

(Ord. O-94-14, passed 4-16-94; Am. Ord. O-97-28, passed 6-25-97; Am. Ord. O-99-26, passed 9-8-99; Am. Ord. O-2000-10, passed 2-2-2000; Am. Ord. O-2001-16, passed 5-16-2001; Am. Ord. O-2002-20, passed 4-10-2002; Am. Ord. O-2003-01, passed 1-22-2003; Am. Ord. O-2005-10, passed 6-15-2005; Am. Ord. O-2007-34, passed 12-18-2007; Am. Ord. O-2012-05, passed 3-7-12)





Location Map


CHEET INDEV


SHEET INDEX	
Sheet #	Description
	General Application
	Ownership & Encumbrance Report
	Project Fact Sheet & Legal Description
	Criteria Statement
	Cover Sheet
	Certified Alta Survey
	Color Rendering, Street Profile, Color
	Photographs
TS-1 of 1	Tree Inventory Plan
P-2 of 1	Landscape Plan
P-2 of 2	Landscape Notes & Details
R-1 of 1	Irrigation Plan
R-1 of 1	Irrigation Notes and Details
R-3 of 3	Irrigation Details & Specifications
SP-1	Dimensioned Site Plan
4-1	Building 1 & 2, First and Second Floor
	Plans, Square Footage Breakdown
\-2	Building 1 & 2, Exterior Elevations
\ -3	Building 3 thru 6, First and Second Floor
	Plans, Square Footage Breakdown
\-4	Building 3 thru 6, Exterior Elevations

Planning & Development Board for Rezoning Meeting March 9, 2017


TOWNHOMES AT CRISPUS COMMONS PHASE II













Filtered Sunlight 2154-60


Linen Sand 2151-60

Hazelnut Crean




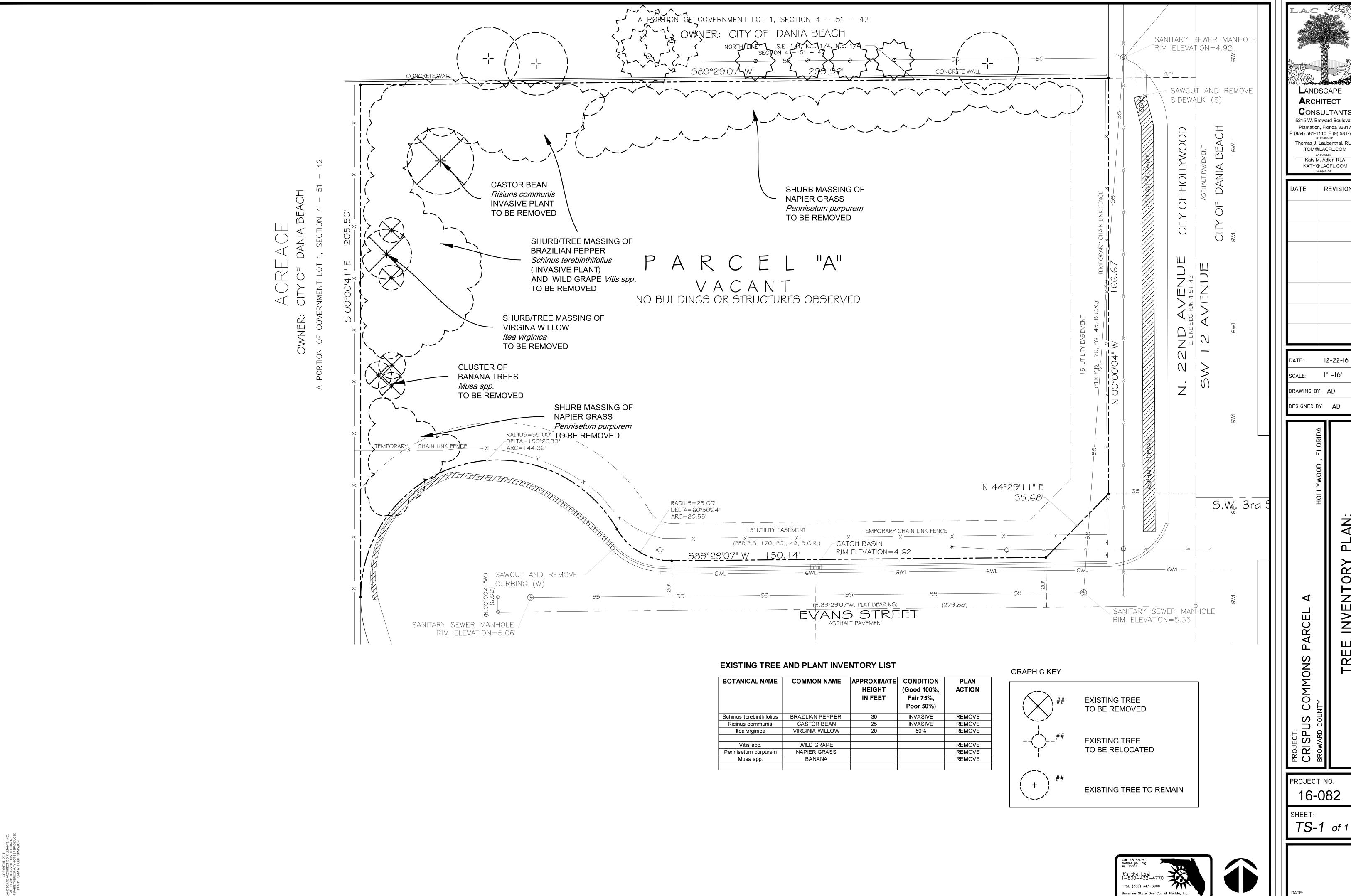















ARCHITECT CONSULTANTS 5215 W. Broward Boulevard Plantation, Florida 33317 P (954) 581-1110 F (9) 581-711 Thomas J. Laubenthal, RLA TOM@LACFL.COM

DATE REVISIONS:

12-22-16 l" =16' DRAWING BY: AD

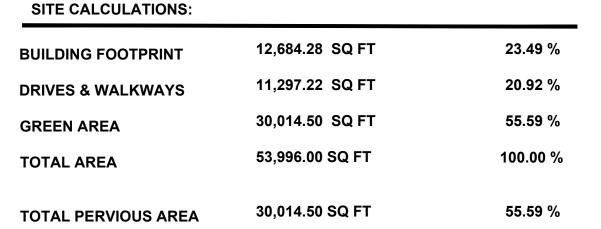
DESIGNED BY: AD

OR

PARCEL COMMONS

PROJECT NO. 16-082

TS-1 of 1



23,981.50 SQ FT

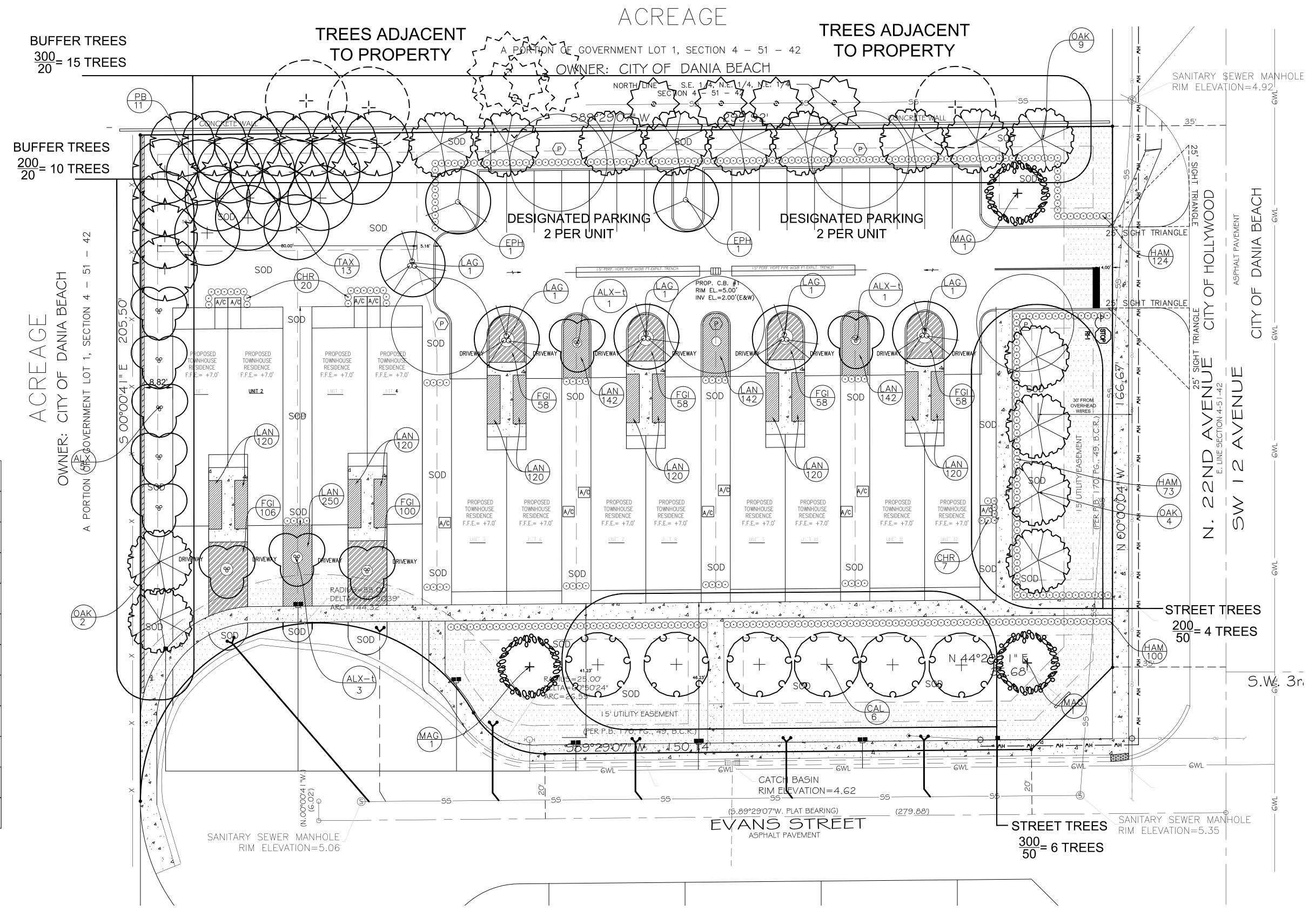
44.41 %

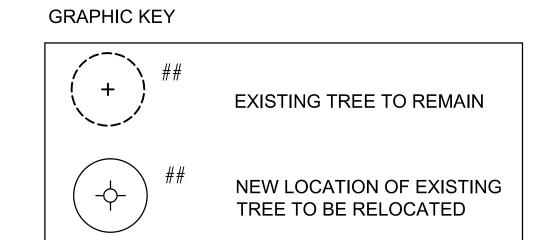
LANDSCAPE CODES FOR CITY OF HOLLYWOOD

TOTAL IMPERVIOUS AREA

ZONE: RS-6 SINGLE FAMILY DISTRICT	REQUIRED	TOTAL PROVIDED
PERIMETER LANDSCAPE & BUFFERS ONE 1 STREET TREE PER 50 LINEAR FEET OR PORTION THEREOF, OF STREET FRONTAGE OF PROPERTY WHEREIN SAID IMPROVEMENTS ARE PROPOSED.	YES	IO TREES
OPEN SPACE ONE TREE PER 1,000 SQ. FT. (INCLUDING ANY FRACTION) OF FRONT YARD AREA. PERVIOUS AREAS ARE TO BE SODDED OR LANDSCAPED WITH LIVING PLANT MATERIAL	YES	30 TREES
PERIMETER BUFFER 1 TREE PER 20LF OF PERIMETER BUFFER	YES	25TREES
VIEW TRIANGLE FOR CORNER LOTS, A SIGHT DISTANCE TRIANGLE MUST BE PROVIDED	YES	YES
VEHICULAR USE AREA 25% OF THE V.U.A IS LANDSCAPED	YES	YES
IRRIGATION PROVIDE 100% IRRIGATION COVERAGE OF AN AUTOMATIC SPRINKLER SYSTEM DESIGNED AND CONSTRUCTED IN ACCORDANCE WITH THE CITY OF HOLLYWOOD CODE REGULATIONS OF THE SOUTH FLORIDA WATER MANAGEMENT DISTRICT.	YES	YES

FGI	Ficus microcarpa 'Green Island' Green Island Ficus	18" Ht X 18" Spr. 18" O.C. sp.	450
CHR	Chrysobalanus icaco "Red Tip" Red Tip Cocoplum	24" Ht X 24" Spr. 24" O.C. sp.	27
LAN	Lantana camera Lantana	6" Ht X 10" Spr. Full 1 Gal. 12" OC spacing	970
HAM	Hamelia patens 'Compacta' Dwarf Firebush	24" ht x20" spr 24" O. C. Spacing	333
CAL	Callophyllum antillanum / brasiliense Brazilian Beauty Leaf	12'ht.x 6' Spr. 6' CT, 3" caliper	6
ALX-t	Ptychosperma elegans Triple Alexander / Solitaire Palm	10'-12' CW staggered heights	10
LAG	Lagerstroemia indica "Natchez" Natchez White Crape Myrtle	12' ht.x 6' Spr 6' CT, 5 trunks min. 1.5" cal. per trunk	5
РВ	Persea borbonia Red Bay	10' O.C. spacing 3 GAL	11
ЕРН	llex x attenuata 'East Palatka' East Palatka Holly (shade tree)	12'ht. x 6'spr., 3" caliper Full to Base	2
MAG	Magnolia grandiflora Southern Magnolia	12' ht.x 6' Spr. 5' CT, 3" caliper	3
OAK	Quercus virginiana Live Oak	14' ht.x 8' Spr. 6' CT, 3" caliper (ROOT GROWERS PLUS)	13
TAX	Taxodium distichum Bald Cypress	12'-14' ht.x 6'-8' Spr. 6' CT, 3" cal DBH	13







Call 48 hours before you dig in Florida

It's the Law! 1-800-432-4770

FP&L (305) 347-3900

Sunshine State One Call of Florida, Inc.

LANDSCAPE ARCHITECT

P (954) 581-1110 F (9) 581-7118

LC-26000422
Thomas J. Laubenthal, RLA
TOM@LACFL.COM

LA-0000563
Katy M. Adler, RLA
KATY@LACFL.COM

LA-6667175

DATE

REVISIONS:

CONSULTANTS

Plantation, Florida 33317

DATE: |2-22-16 SCALE: |" = |6' DRAWING BY: AD

DESIGNED BY: AD

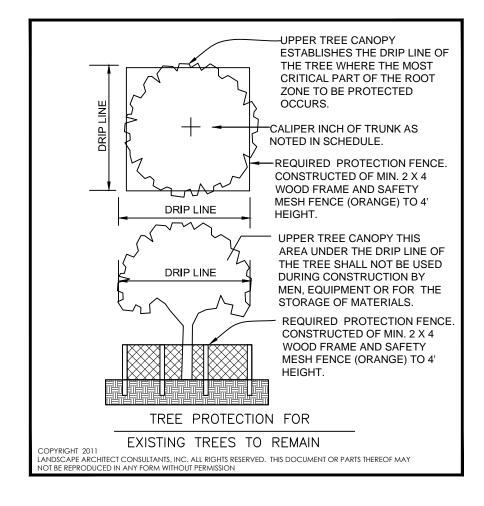
LANDSCAPE PLAN:

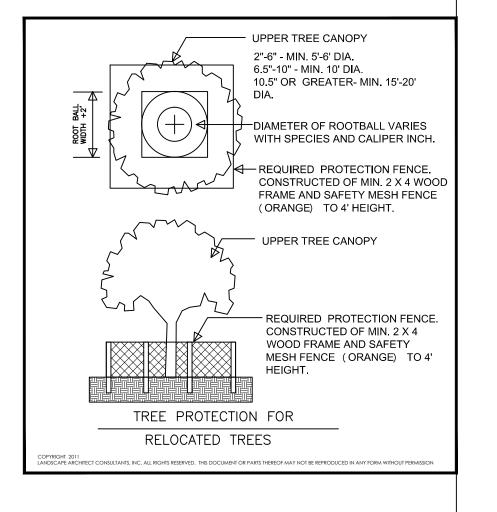
CRISPUS COMMONS
BROWARD COUNTY

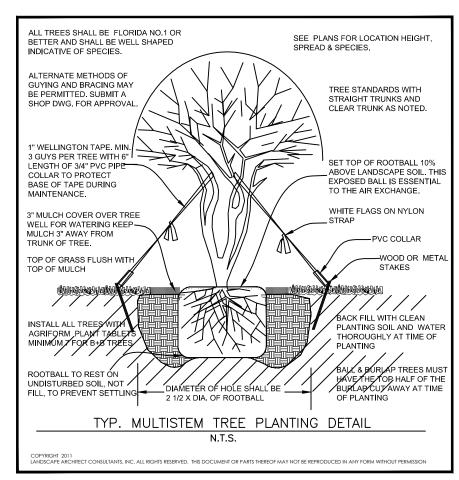
PARCEL

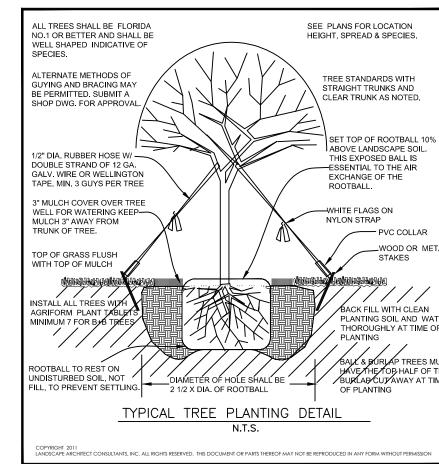
PROJECT NO. 16-082

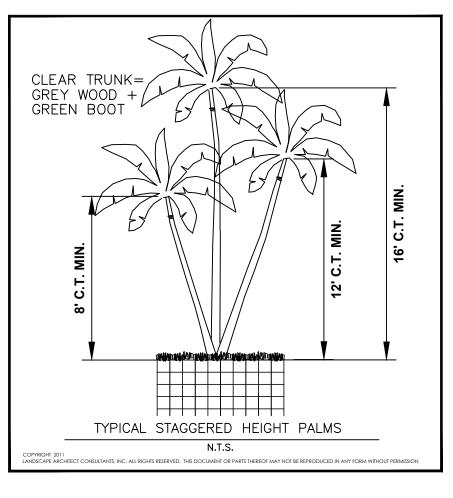
SHEET: **LP-2** of 1

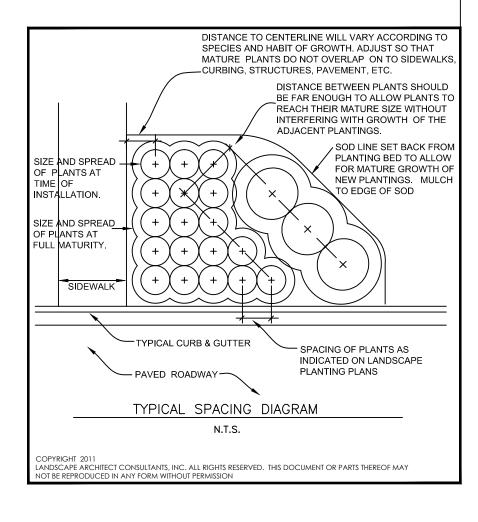


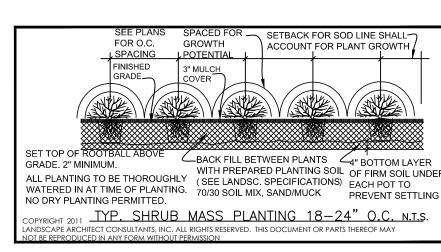






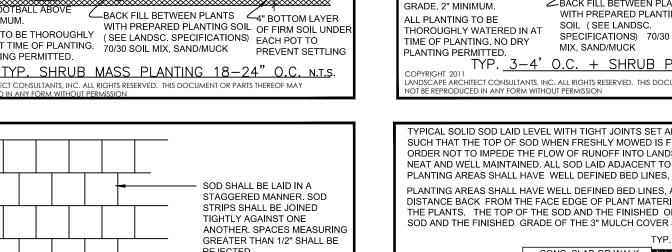


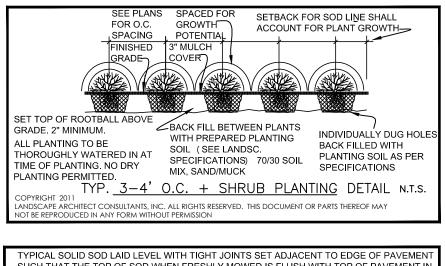


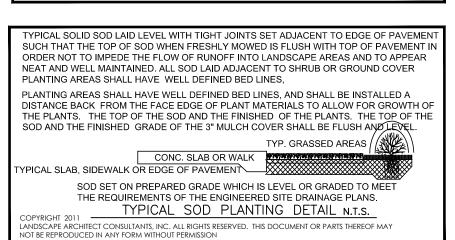


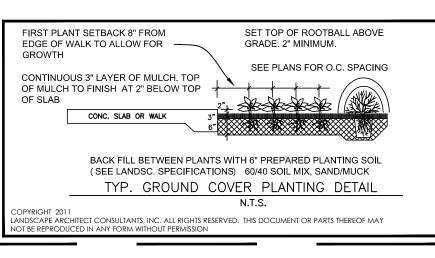
SOD PLANTING DETAIL

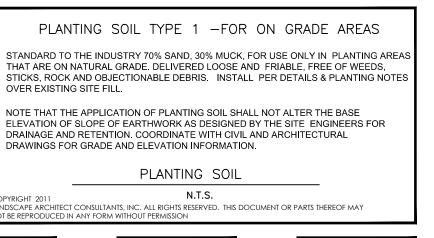
NOSCAPE ARCHITECT CONSULTANTS INC. ALL RIGHTS RESERVED. THIS DOCUMENT OR PARTS THEREOF MAY

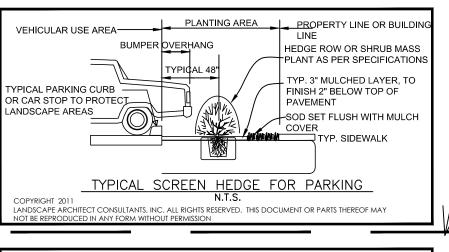


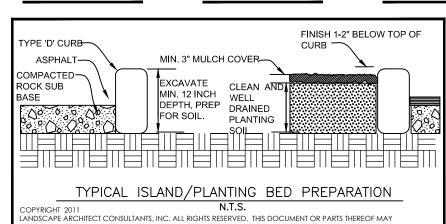












PLANTING NOTES

- 1. All sizes for plant material shown on plan are to be considered as minimums. All plant material must meet or exceed all minimum requirements for both height and spread. Any other requirements for specific shape or effect as noted on the plan will also be required for final acceptance.
- 2. All plant material furnished by the Landscape Contractor shall be Florida No.1 or better, unless otherwise specified, and shall be installed as specified in the most current edition of Grades and Standards for Nursery Plants, Part I by the Florida Department of Agriculture, Consumer Services Division, State Plant Board of Florida.
- 3. Landscape Design and installation shall conform to xeriscape landscape principles as included in the South Florida Water Management District's xeriscape Principle Guide II, updated version. Xeriscape requirements apply to all materials required by code. Additional plantings over and above code are provided to develop a higher aesthetic than code requires, and are not bound by these minimum standards.
- 4. In addition to these requirements all local landscape codes and requirements shall be met as a part of this base bid and contract in order to satisfy the review and approval of the governing municipality.
- 5. Quantities for landscape materials as noted on plans supersede any quantities listed in summary tables or lists.
- 6. All landscaping scheduled to occur in vehicular use areas shall be protected from vehicular encroachment by curbing or other durable barriers.
- 7. All planting holes shall have a minimum diameter of $2^{1/2}$ times the diameter of the plant ball and have a minimum of 12" of soil on all sides of the plant ball. All planting holes shall be excavated to remove all objectionable materials, such as asphalt, sub-base, concrete, rock, caustic materials with an excessive soil Ph, or similar materials not suited for landscape planting. Planting hole(s) shall be dug to a depth that is 90% the height of the root ball, with the installed root ball resting on undisturbed soil. Top of root ball to be 10% above final grade. For small caliper trees of 4" or less, plant the root ball above grade 1" for every 1" caliper. (i.e. if you have a 3" caliper tree plant the rootball 3" above grade. For all shrubs and ground cover plant the rootball minimum 2" above grade.
- 8. All plant material shall be installed in planting soil that is delivered to the site in a clean, loose and friable condition. All soil shall have well draining characteristics. Soil must be free of all rocks, sticks, objectionable debris including weeds and weed seed. Minimum soil depth requirements may vary with each municipality. See details and local codes for clarification.
- 9. All plant materials shall be thoroughly watered in at the time of planting. No dry planting shall be permitted.
- 10. Local codes require specific formulas for the use of native plants, as well as calculations for required number of code size trees by type and caliper inch. See code calculation tables provided with plan drawings.
- 11. Plans and new plantings shall be required to provide for safe sight lines at all access and egress points from the site, as well as intersections. All emergency equipment such as fire hydrants shall be maintained as visible and accessible, free of obstruction by new plantings. Trees require setbacks from lighting poles and fixtures. The contractor is required to field adjust the location of plant materials to meet these standards as work in contract.
- 12. Fertilizer shall be applied directly to the surface of the plant bed immediately after installation and prior to mulching.


 Turf Areas Sunniland Fertilizer 16-4-8, applied per mfg. recommendation noted on the bag.

 Shrub Areas Atlantic Fertilizer 12-6-8 plus Minors, applied per mfg. recommendation noted on the bag.

 Canopy Trees- Atlantic Fertilizer 12-6-8 plus Minors, applied per mfg. recommendation noted on the bag.

 Atlantic Fertilizer Palm Mix 8-4-12 plus Minors, applied per mfg. recommendation noted on the bag.
- 13. All landscape areas not covered by shrubs or ground cover shall be planted with sod, and conversely all areas not covered by sod shall be covered with mulch to a minimum depth of (3) three inches of cover when settled. Mulch shall be kept 3" away from the face of the trunk (tree or palm). Eco-Cypress mulch or Eco-Melaleuca mulch shall be used; see natural mulch products at www.mulchingsolutions.com for product information or call 561-499-8148.
- 14. Sod shall be (as noted) solid sod, and shall be laid on a smooth planting base which has been graded to meet the drainage characteristics of the site. All sod shall be laid with closely fitted joints, and shall be in a green and healthy growing condition at planting. Sod shall be free of disease, debris, sticks, rocks and weeds. Variety as specified in plans. Where sod is abutting shrub and/or ground cover beds, the sod line shall be cut in a clean smooth line (radial or straight) free of any jagged or crooked edges.
- 15. All landscape areas shall be finished graded such that they are flush and level with the surrounding paved surfaces as not to impede the flow of drainage into landscape areas and to prevent the back wash of mulch and debris onto paved areas.
- 16. All new landscaped areas shall be excavated of all road rock, existing site fill down to a depth of 12" minimum from top of curb. SEE DETAIL THIS SHEET FOR SPECIFICS.
- 17. All landscape areas shall be irrigated by a fully automatic system adjusted to provide 100% coverage. All heads shall be adjusted to minimum 100% overlap.
- 18. The irrigation system shall be equipped with a rain sensor shutoff device, hard wired to over ride the time clock, controller or pump station in the event of rain or equally wet conditions. This requirement conforms to the County and SFWMD ordinance.
- 19. Any existing trees and their root zones on site shall be protected from damage during construction. All trees/palms to be removed or relocated shall require proper permitting and documentation of size, species, condition and proposed action. Established values for mitigation is required in the case of removals. Trees to be relocated shall be free of any hazardous defects and/or characteristics including but not limited to: Girdling roots, codominant leaders with bark inclusions, active trunk decay, stub cuts, open trunk wounds and broken leader(s). All permitting and review processes must be completed prior to any work being done. Any relocation's shall be root pruned in advance except for palm species. Palm fronds shall be hurricane cut in advance for any Sabal Palms to be relocated.
- 20. All selective trimming of existing and/or relocated trees on site, shall be done applying the standards of the American National Standards Institute, ANSI 300, 2001.
- 21. All new trees and relocated trees shall be guyed and braced applying the Standards of the National Arborist Association Guide Lines 1988 edition or most current.
- 22. All trees and palms shall be setback from roadways, walks and utility clear zones as required to conform to safety standards of the local municipality, FDOT and/or the utility companies, whether the plans show dimensions or not. These standards shall supersede all plan documents and are included in the work required by the contractor to complete the project.
- 23. Any substitutions to plant materials for areas addressed on the plans shall be approved by the governing municipality prior to work performed.
- 24. Landscape materials shall be maintained during construction as part of this base contract and any materials that die or decline below grades and standards shall be replaced immediately for final acceptance.
- 25. All landscape materials are guaranteed for full replacement including the material and labor for a period of one year from the time of final acceptance. This applies to any materials which are dead or have declined below grades and standards. The guarantee is void only in cases of 75 mph hurricane force winds at the site and/or a freeze below 35 degrees when established by the weather bureau as effecting the project location.
- 26. Medium and large maturing palms shall be planted at least 3' (feet) from all hardscapes and at least their typical frond length from a building or light pole.
- 27. Medium and large maturing trees shall be planted at least 5' (feet) from all hardscapes (e.g. sidewalks, driveways, pavers, curbs, etc.) They shall be planted a minimum of 10' (feet) from a building or light pole.





LANDSCAPE
ARCHITECT
CONSULTANTS
5215 W. Broward Boulevard
Plantation, Florida 33317

(954) 581-1110 F (9) 581-7118
LC-26000422
Thomas J. Laubenthal, RLA
TOM@LACFL.COM
LA-0000563
Katy M. Adler, RLA
KATY@LACFL.COM
LA-6667175

REVISIONS

DATE: 12-22-16

SCALE: N.T.S.

DESIGNED BY: AD

DRAWING BY: AD

IDA

OLLYWOOD , F

HOLE I WOK

 ∞

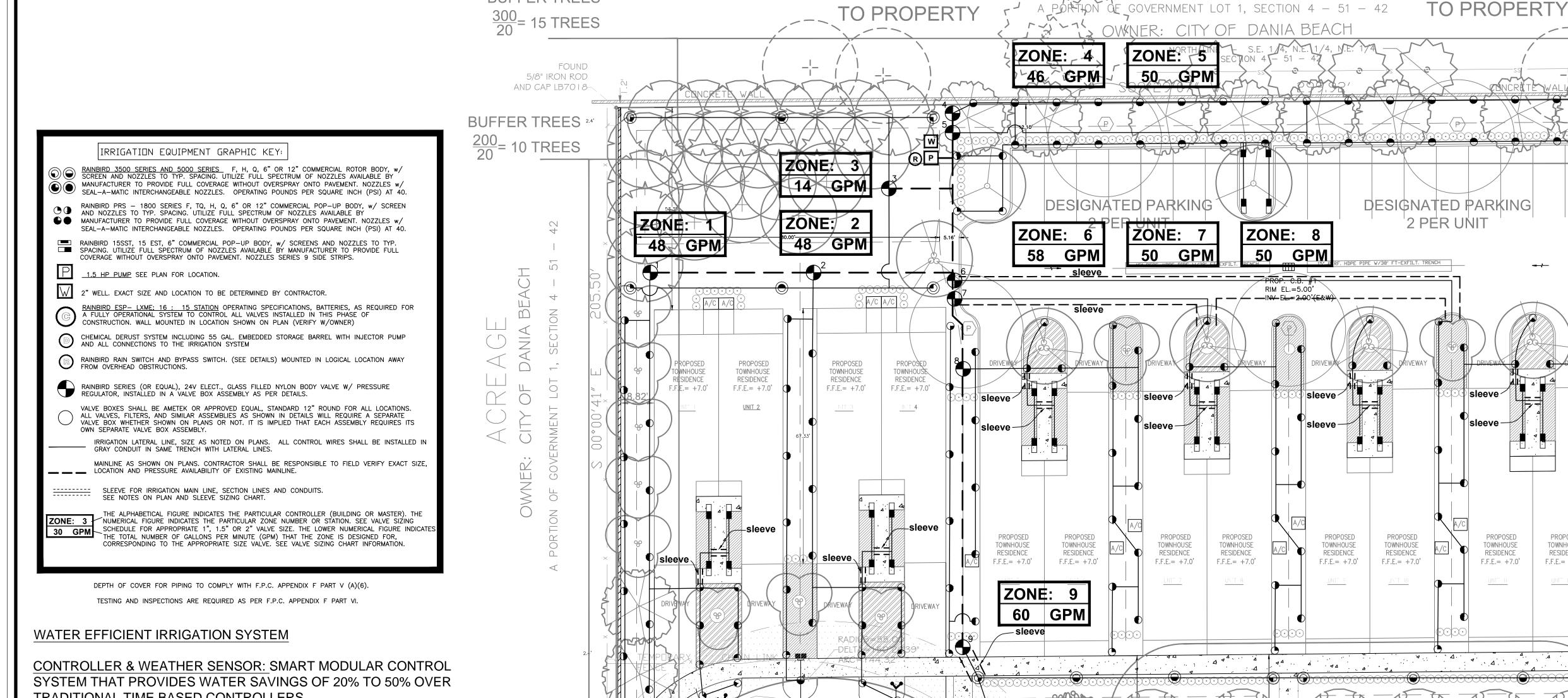
2

JS PARCEL A

CRISPUS COMMONS
BROWARD COUNTY

PROJECT NO. 16-082

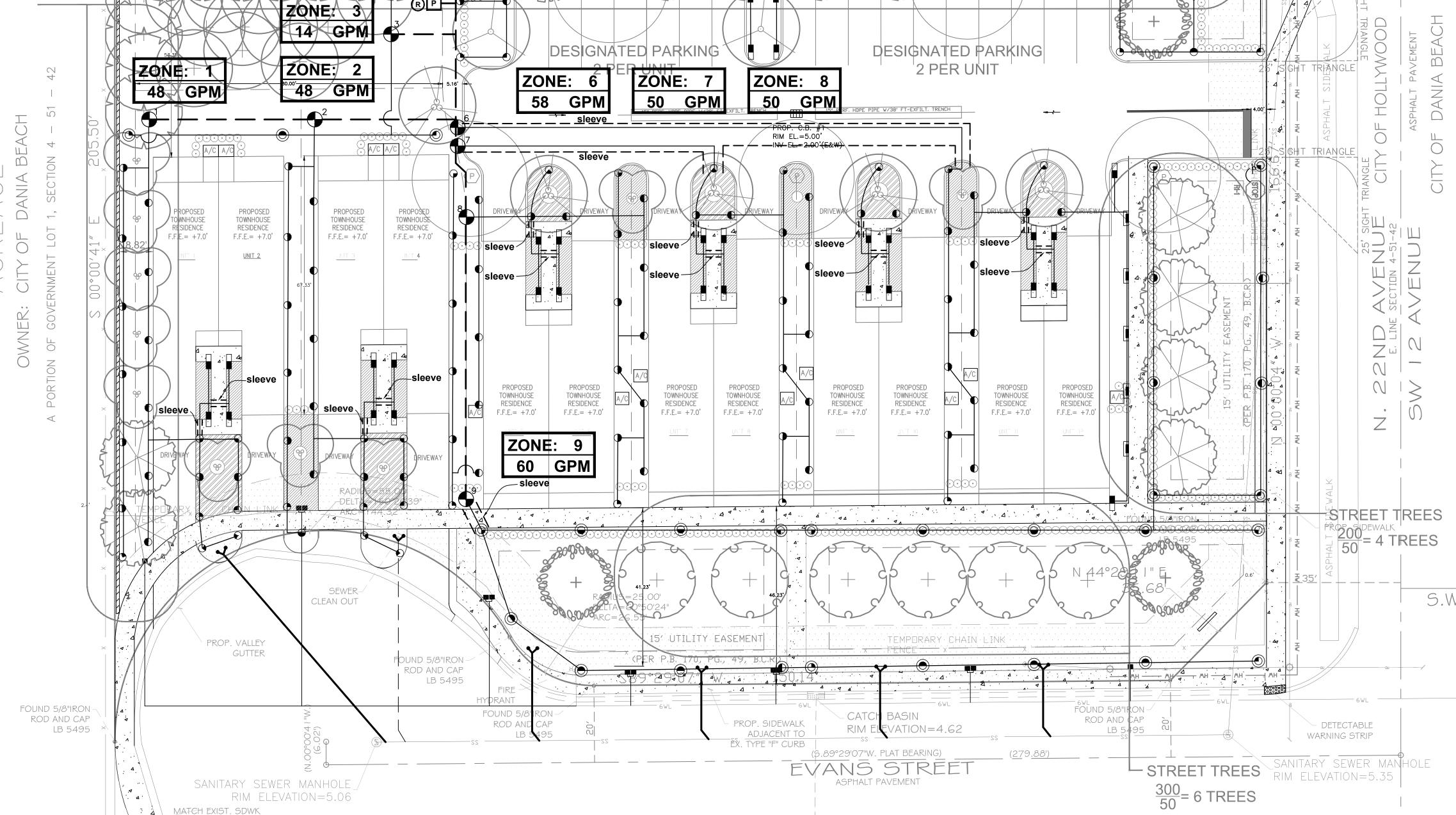
SHEET: **LP- 2** of 2



TO THE SOUTH

BUFFER TREES

TREES ADJACENT



ACREAGE

A PORTION OF GOVERNMENT LOT 1, SECTION 4 - 51 - 42

TREES ADJACENT

FOUND 5/8"

FP&L (305) 347-3900 Sunshine State One Call of Florida, Inc.

LANDSCAPE **A**RCHITECT

CONSULTANTS

5215 W. Broward Boulevard Plantation, Florida 33317

P (954) 581-1110 F (9) 581-711

Thomas J. Laubenthal, RLA

TOM@LACFL.COM

SANITARY SEWER MAN RIM ELEVATION=4.92

Katy M. Adler, RLA KATY@LACFL.COM DATE REVISIONS:

> 12-22-16 l" = 16' SCALE: DRAWING BY: AD DESIGNED BY: AD

> > PARCEL RRIG,

COMMONS ECT: PROJE CRI

PROJECT NO. 16-082

SHEET: IR-1 of 1

DATE: THOMAS J. LAUBENTHAL #LA-0000563 #LC-26000422

TRADITIONAL TIME BASED CONTROLLERS. AUTOMATIC SHUT-OFF THE CONTROLLER WHEN RAIN IS DETECTED, RESULTING IN WATER SAVING OF 15% TO 20%.

SEAL-A-MATIC(SAM): CHECK VALVES PREVENT DRAINAGE FROM HEADS AT LOWER ELEVATIONS, STOP WATER WASTE AND ELIMINATE LANDSCAPE DAMAGE DUE TO FLOODING AND/OR **EROSION**

CYCLE+SOAK: MAXIMIZE WATER USE AND PREVENT RUNOFF.

RAIN CURTAIN MPR NOZZLE TECHNOLOGY: ELIMINATING OVER SPRAY WHICH RESULTS IN WATER SAVINGS

ROTORS: 5000 SERIES, PRESSURE REGULATOR & LOW ANGLE NOZZLE: 15% T0 45% WATER SAVINGS.

ROTORS: 3000 SERIES, PRESSURE REGULATOR & LOW ANGLE NOZZLE: 15% T0 45% WATER SAVINGS.

SPRAY HEADS: 1800 SERIES WITH LOW GALLON NOZZLES ADJUSTED TO AVOID OVER SPRAY ONTO PAVED SURFACES.

IRR. DETAIL - TIME CLOCK CONTROLLER MINIMUM REQUIREMENTS RAINBIRD MFG. = MODEL ESP-LX-24 A. 24 STATION CLOCK W/ MULTIPLE PROGRAMMABLE FEATURES

B. INDIVIDUAL ZONE SETTINGS IN 1-120 MINUTE INCREMENTS, WITH TIME OF DAY, MULTIPLE START TIMES, 365 DAY CALENDAR. PLUS ODD-EVEN DAY WATERING OPTIONS.
 C. WATER BUDGET AND SEASONAL PROGRAM ADJUSTMENTS WITHIN 1% TO 300% ADJUSTMENT RANGE

D. DEFAULT PROGRAM SETTING TO RETAIN MEMORY IN CASE OF POWER LOSS.

F. RAIN AND MOISTURE SENSOR BYPASS TO OVER RIDE SYSTEM

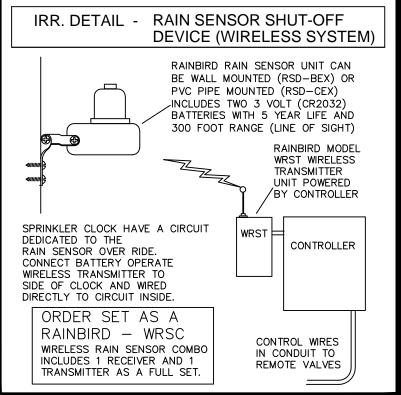
E. BATTERY BACK UP RESERVE POWER FOR MINIMUM 3 DAYS.

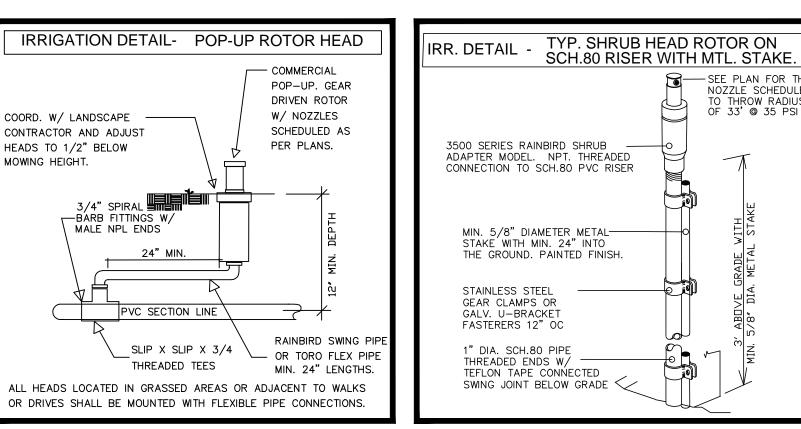
FOR A, B, C AND D (DRIP CYCLES)

G. EASY PROGRAMMING GUIDE IN FACE PANEL OF UNIT.

H. DIAGNOSTIC SELF TEST CIRCUIT BREAKER FOR WIRE FAULTS

J. 120VAC +10%, 60 HZ WITH 26.5 VAC, 1.9 AMP OUTPUT





CODE #	REQUIREMENT	SIAIUS	METHOD
A-1	IRRIGATION PLANS SHOWN AS FULL SCHEMATICS	PROVIDED	SEE PLANS
A-2.a	SOURCE CONNECTION AND DESIGN CAPACITY	PROVIDED	SEE PLANS
A-2.b	WATER PRESSURE AT POINT OF CONNECTION (POC)	PROVIDED	PUMP SPECS
A-2.c	WATER METER SIZE	N.A.	N.A.
A-2.d	BACK FLOW PREVENTOR TYPE	N.A.	N.A.
A-2.e	FULL PUMP STATION SPECIFICATION AND DETAILS	PROVIDED	PUMP SPECS
A-2.f	PRECIPITATION RATE EXPRESSED IN INCHES PER HOUR	PROVIDED	DETAILS+SPECS
A-2.g	FLOW RATE SCHEDULE WITH PIPE SIZING CHART	PROVIDED	DETAILS+SPECS
A-2.h	COMPLETE IRRIGATION LEGEND FOR HEADS & VALVES	PROVIDED	DETAILS+SPECS
		-	-
B-1	IRRIGATION SYSTEM MATCHED TO PLANT MATERIAL TYPE	PROVIDED	SEE PLANS
B-2	SEPARATION OF TURF AND SHRUB WHERE PRACTICAL	PROVIDED	SEE PLANS
B-3	PRODUCTS LIST AND SPECIFICATION FOR ALL EQUIPMENT	PROVIDED	PLAN KEY
B-4	HEAD SPACING DIAGRAM WITH REQUIRED OVERLAP	PROVIDED	DETAILS+SPECS
B-5	FREE FLOW CONDITION PROTECTION FROM MAIN BREAKS	PROVIDED	DETAILS+SPECS
B-6	RAIN SENSOR SWITCH OR SOIL PROBE (Sect. 373.62.FS)	PROVIDED	DETAILS+SPECS
B-7	PROGRAMMABLE CONTROLLER SPECIFICED W/ REQ. OPTIONS	PROVIDED	DETAILS+SPECS
B-8	NO ITEM LISTED IN CODE FOR THIS NUMBER	N.A.	N.A.
B-9	AUTOMATIC CONTROLLER W/ SEASONAL SETTING ADJUST.	PROVIDED	DETAILS+SPECS
B-10	TOTAL LIST OF CONTROLLER REQUIREMENTS	1-	DETAILS+SPECS
B-10.a	PROGRAMABLE FOR MINUTES, DAYS OR WK. & T. OF DAY	PROVIDED	DETAILS+SPECS
B-10.b	PROGRAMABLE FOR MULTIPLE START TIMES	PROVIDED	DETAILS+SPECS
B-10.c	AUTOMATIC SHUT-OFF AFTER ADEQUATE RAIN FALL	PROVIDED	DETAILS+SPECS
B-10.d	MAINTAIN BACK-UP POWER & PROGRAM FOR MIN. 3 DAYS	PROVIDED	DETAILS+SPECS
B-10.e	PROGRAMS ADJUSTABLE TO WATER RESTRICTION REQ.	PROVIDED	DETAILS+SPECS
B-11	RECOMMENDED MAINTENANCE SCHEDULE FOR IRR. EQUIPT.	PROVIDED	DETAILS+SPECS
B-12	HEADS ON SAME ZONES W/ MATCHED PRECIPITATION RATE	PROVIDED	SEE PLANS
B-13	DESIGN UNIFORMITY FOR EMITTER TYPE, SPACING, PRESSURE	PROVIDED	DETAILS+SPECS
B-14	MEASURABLE IRR. WATER USE FOR SYSTEM OVER 70 GPM	PROVIDED	DETAILS+SPECS
B-15	PLANS TO INCLUDE FINAL SYSTEM TESTING REQUIREMENTS	PROVIDED	DETAILS+SPECS
B-16	SCHEMATIC DESIGN TO DEFINE ZONES & PLANT TYPES	PROVIDED	SEE PLANS
B-17	RAIN SENSOR SWITCH OR SOIL PROBE (Sect. 373.62.FS)	PROVIDED	DETAILS+SPECS
B-18	PROVIDE TRACER WIRE WITH MAIN LINES OVER 2" DIA.	PROVIDED	DETAILS+SPECS
B-19	WELL BASES SYSTEMS REQUIRE PUMP CYCLE CONTROL	N.A.	N.A.
B-20	HEADS ON HIGH SLOPES WILL REQUIRE CHECK VALVES	N.A.	N.A.
B-21	NOZZLE PRECIPITATION RATES MATCHED WITHIN 20%	PROVIDED	DETAILS+SPECS
B-22	NO WATER SPRAY UNDER ROOF OVERHANGS.	N.A.	N.A.
B-23	APPLY SMALL AREA EMMITTERS FOR AREAS UNDER 4 FT.	PROVIDED	SEE PLANS
B-24	PRESSURE REGULATING VALVES REQUIRED OVER 50 PSI	PROVIDED	PROVIDED
С	REQUIREMENTS PROVIDED FOR END USER	-	-
C.1	IRRIGATION SCH. INFO, PROVIDED + INSTRUCTION	AT C.O.	AT C.O.
C-2	AS-BUILT PLANS TO BE PROVIDED TO END USER	AT C.O.	AT C.O.
C-3	OPERATION SCHEDULES FOR ESTABLISHMENT + REG. USE	AT C.O.	AT C.O.
C-4	EQUIPMENT MAINTENANCE DOCUMENTS TO BE PROVIDED	AT C.O.	AT C.O.
C-5	WHERE POSSIBLE MAINT. INFO TRANSFER TO NEXT OWNER	N.A.	N.A.
		1	1
D	BACK FLOW PREVENTOR TO BE RECERTIFIED ANNUALLY	N.A.	N.A.
_	-	1-	 -
			L

LORIDA FRIENDLY CODE REQUIREMENTS

STATUS METHOD

OR IRRIGATION PLANS AND DETAILS

CODE # REQUIREMENT

GENERAL SPRINKLER NOTES:

- 1. IRRIGATION CONTRACTOR IS RESPONSIBLE TO COORDINATE WITH ALL OTHER DRAWINGS OF THE PROJECT TO RESOLVE COORDINATION AND POTENTIAL CONFLICTS WITH EXISTING UNDERGROUND PIPES AND UTILITIES OR WORK BY OTHERS, PRIOR TO ANY WORK BEING DONE. MOST MAIN LINES SHARE ALIGNMENT WITH PERIMETER UTILITY EASEMENTS & SIGNIFICANT LANDSCAPE BUFFER PLANTINGS. AVOID CONFLICTS WITH ROOTBALL AREA OF TREES.
- 2. THE IRRIGATION CONTRACTOR IS RESPONSIBLE TO CALL FOR LOCATIONS AND TO COORDINATE WITH LOCAL AGENCIES TO IDENTIFY LINES, PIPES, CABLES OF EASEMENTS WITHIN THE EFFECTED AREAS, PRIOR TO WORK.
- 3. THE INSTALLING CONTRACTORS ARE RESPONSIBLE FOR THEIR OWN LICENSE, AND PERMITS WITHIN THE MUNICIPALITY AND MIAMI—DADE COUNTY AS WELL AS THE RELATED FEES WITHIN THE CONTRACT PRICE. PERMITS FOR SOUTH FLORIDA WATER MANAGEMENT DISTRICT ARE PULLED BY THE OWNER. (QUALIFIED APPLICANT 104.6.1.2) PERMITS WILL ONLY BE ISSUED TO QUALIFIED PEOPLE OR FIRMS. QUALIFICATION SHALL BE IN ACCORDANCE WITH; THE RULES OF THE BROWARD COUNTY CENTRAL EXAMINING BOARD, ORDINANCE 78—9 AND CHAPTER 9 OF THE COUNTY CODES; STATE DBPR, CHAPTER 489, PART 1 OF FLORIDA STATE STATUTES; OR OTHER EXAMINING BOARDS APPROVED BY THE BROWARD BOARD OF RULES AND APPEALS.
- 4. THE HORIZONTAL CONTROL FOR THE PROJECT WILL BE ESTABLISHED BY THE GENERAL CONTRACTOR WHO WILL LOCATE AND STAKE PROPERTY LINES, ALL RECORDED EASEMENTS, LIMIT OF WORK LINE, LIGHT POLES, PAVED AREAS, PARKING ISLANDS, DRAINAGE STRUCTURES AND RELATED FEATURES.
- 5. ALL MAINS AND SECTION LINES ARE SHOWN SCHEMATICALLY. LINES WHERE EVER POSSIBLE SHALL BE CONSOLIDATED INTO COMMON TRENCHES. THE CONTROL WIRES IN GRAY ELECTRICAL CONDUIT SHALL BE LOCATED UNDER THE MAIN FOR PROTECTION.
- 6. ALL MAIN LINES SHALL BE BURIED A UNIFORM 24" BELOW GRADE. ALL SECTION LINES SHALL BE INSTALLED A MINIMUM OF 12" BELOW GRADE.
- 7. SLEEVES UNDER ROADWAYS MAY BE DEEPER THAN 24" TO COORDINATE WITH ROADWAY CONSTRUCTION REQUIREMENTS OR TO COORDINATE WITH UTILITIES. SLEEVES UNDER PAVED PARKING AREAS WILL TYPICALLY MAINTAIN A 24" DEPTH TO ALIGN WITH MAIN LINE INSTALLATION DEPTHS.
- 8. ALL MAIN LINE PIPE SHALL BE SCHEDULE 40 PVC NEW PIPE ONLY. TYPE 1, PIPE, ASTM D-2241.
- 9. ALL SECTION LINE PIPE FROM 3/4" TO 2" I.D. SHALL BE SCHEDULE 40 PVC NEW PIPE ONLY. TYPE 1, PIPE, ASTM D-2241. ALL SECTION LINE PIPE FROM 2.5" TO 6" SHALL BE SDR-26 (160 PSI) PVC 1120 TYPE 1 PIPE.
- 10. ALL PIPING IS SIZED TO MEET DESIGN CALCULATIONS FOR GPM FLOW AND FOR A PRE—DESIGNED CUSHION TO ALLOW FOR NOMINAL REPAIRS AND FOR MODIFICATIONS TO THE SYSTEM WHICH OCCUR OVER TIME IN NORMAL OPERATION OF SYSTEM. LINE SHALL BE INSTALLED TO THE SIZE AS SHOWN IN PLANS. DOWN SIZING LINES IS NOT PERMITTED WITHOUT A CHANGE ORDER AND A REVISION OF THE DRAWING. THE CONTRACTOR MAY SUGGEST REVISION OR VALUE ENGINEERING WITH THE LANDSCAPE ARCHITECT FOR REVIEW AND WRITTEN APPROVALS PRIOR TO IMPLEMENTATION.
- 11. ALL PVC SOLVENT WELDED ASSEMBLY SHALL BE CLEANED AND PRIMED PRIOR TO THE SOLVENT WELD.
 ALL PVC CEMENT SHALL CONFORM TO ASTM D-2564. ALL PVC PIPE CLEANER SHALL CONFORM TO ASTM F-656
- 12. ALL WORK SHALL BE DONE IN A GOOD WORKMAN-LIKE MANNER AND IN ACCORDANCE WITH THE MANUFACTURERS RECOMMENDATIONS AND STANDARDS OF THE FLORIDA IRRIGATION SOCIETY, BROWARD CHAPTER AND FLORIDA BUILDING CODE APPENDIX F.
- 13. ALL CONTROL WIRES SHALL BE U.L. APPROVED DIRECT BURIAL TYPE PLASTIC COATED WIRE, AWG SIZE MINIMUM 14 GAUGE SOLID OR 12 STRAND WIRE. ALL SPLICES SHALL BE MADE WITH RAINBIRD ST-03 SNAP TIGHT WATERPROOF CONNECTORS. ALL WIRES SHALL BE MARKED WITH DURABLE TAGS IDENTIFYING EACH AND ALL WIRES.
- 14. ALL CONTROL WIRES SHALL BE INSTALLED IN U.L. APPROVED SIZE OF CLASS 160 GRAY ELECTRICAL CONDUIT WITH SWEEPS UP INTO A PULL BOX OR VALVE BOX ASSEMBLY.
- 15. THE IRRIGATION CONTRACTOR SHALL BRING THE CONTROL WIRES TO THE TIMECLOCK/CONTROLLER AND CONNECT ALL WIRING ON THE LOW VOLTAGE SIDE OF THE PANEL. ALL HIGH VOLTAGE WIRING AND POWER IS PROVIDED BY THE PUMP MANUFACTURER AND THE OWNER. LABEL ALL CONTROL WIRES AT THE PANEL TO CONFORM TO THOSE IN THE FIELD.
- 16. ALL VALVE BOXES AND PULL BOXES FOR CONTROL WIRES SHALL BE AN AMETEX BOX, MINIMUM 10" DIAMETER ROUND BOX. ONE PER EACH VALVE.
- 17. EACH LENGTH OF MAIN LINE BETWEEN THE PUMP STATION AND EACH ISOLATION VALVE SHALL BE PRESSURE CHECKED AND INSPECTED BY THE DESIGN PROFESSIONAL. PRESSURE MUST MAINTAIN A MINIMUM OF 5 PSI LOSS IN 24 HOURS FROM A 100 PSI PRIMING FOR ANY GIVEN TEST LENGTH.
- 18. THE SPRINKLER CONTRACTOR SHALL COORDINATE WITH THE WATER DEPARTMENT TO INSTALL THE BACK FLOW PREVENTOR ACCORDING TO LOCAL CODES & STANDARDS ADJUSTING TO SCHEDULES OF EQUIPMENT, PIPING, MATERIALS FOR SIGN OFF AND APPROVALS. CODE REQUIREMENTS TAKE PRECEDENT OVER DETAILS & SPECIFICATIONS.
- 19. THE FULL SPECTRUM OF NOZZLES, NOZZLE ANGLES, FULL CIRCLE, PART CIRCLE & ADJUSTABLE PATTERN HEADS IS TO BE EMPLOYED IN THIS CONSTRUCTION. THE CONTRACTOR SHALL ADJUST THE SYSTEM FOR COMPLETE COVERAGE WITH THE MANUFACTURERS RECOMMENDED 100% OVERLAP, AND UTILIZE THE ADJUSTABLE PATTERN HEADS TO AVOID OVERSPRAY TO PAVED SURFACES. THE CONTRACTOR IS ALSO TO INCLUDE IN HIS BID AND PROVIDE FOR THE INSTALLATION OF ANY ADDITIONAL HEADS REQUIRED TO BE ADDED TO INSURE COVERAGE FOR THE PROJECT.
- 20. ALL HEADS SHALL BE SET USING THE MANUFACTURES RECOMMENDED SWING JOINT ASSEMBLIES INCLUDING SPIRAL BARB FITTINGS AND THICK WALL PIPE OR SUBMIT SHOP DRAWINGS FOR APPROVAL.
- 21. ALL MATERIALS ARE GUARANTEED FREE FROM DEFECTS AND ALL WORKMANSHIP AND INSTALLATION ARE GUARANTEED FOR THE COST OF FULL REPLACEMENT FOR A PERIOD OF ONE YEAR FROM THE TIME OF COMPLETION AND FINAL ACCEPTANCE OF EACH SEPARATE, COMPLETED, AND FULLY OPERATIONAL SYSTEM.

IRRIGATION DETAIL PRESSURE TESTING MAIN LINES

MAIN LINE PIPE SHALL BE INSTALLED WITH A MINIMUM OF 18" OF COVER. NO ROCK SHALL BE IN CONTACT WITH PIPE.

MAIN LINE PIPE SHALL BE SCHEDULE 40 PVC PIPE ONLY, WITH SOLVENT WELDED FITTINGS, INSTALLED AS PER THE MANUFACTURERS RECOMMENDATIONS INCLUDING PIPE CLEANER AND SOLVENT WELDING.

ALL NEW CONSTRUCTED MAIN LINES MUST BE PRESSURE CHECKED PRIOR TO BACK FILLING. PRESSURE CHECKS SHALL INCLUDE INSTALLED VALVE ASSEMBLIES, WITH TEMPORARY CAPS TO CLOSE THE SYSTEM. PRESSURE SHALL BE BROUGHT UP TO 100 PSI, WITH A PRESSURE GAUGE IN PLACE, AND LEFT AT THAT PRESSURE FOR 24 HOURS. ANY PRESSURE LOSS OF GREATER THAN 5 PSI IN 24 HOURS IS A FAILURE OF THE MAIN.

ANY LEAKS OR BREAKS IN THE MAIN SHALL BE LOCATED AND REPAIRED, THEN THE MAIN LINE SHALL BE RETESTED BY THE SAME PROCEDURE, FOR FINAL APPROVAL AND ACCEPTANCE.

IRRIGATION DETAIL - PIPE SIZING NOTES

PIPES ARE SIZED SPECIFICALLY TO THE ANTICIPATE THE USE OF THE APPROPRIATE NOZZLE REQUIRED FOR ADEQUATE COVERAGE WITHOUT OVERSPRAY. THE PIPE SIZE IS DESIGNED WITH A REASONABLE MINIMUM CUSHION IN THE LINE SIZE THAT WILL ALLOW THE OWNER THE LATITUDE TO EFFECT NORMAL REPAIRS AND CHANGES OVER COMING YEARS. DO NOT REDUCE THE LINE SIZES FROM THE SCHEDULE SHOWN.

NO PVC PIPE AND FITTINGS, SMALLER THAN 3/4" PIPE SHALL BE PERMITTED, EXCEPT FOR SWING JOINT ADAPTERS TO FLEX PIPE FITTINGS. ALL SECTION LINE PIPE SHALL BE STANDARD INDUSTRY PIPE SIZES 3/4", 1" 1 1/4", 1 1/2", 2" 2 1/2", 3', AND 4" PIPE, WITH APPROPRIATE NEW SCH. 40 PVC FITTINGS FOR SOLVENT WELDED ASSEMBLY USING CLEANERS/PRIMERS.

IT IS THE INTENT OF THE LANDSCAPE ARCHITECT / DESIGNER
TO PROVIDE A SCHEMATIC DRAWING DEMONSTRATING THE
RECOMMENDED PIPING LAYOUT. THE CONTRACTOR SHALL CON—
FORM TO THAT PLAN DIAGRAM WHEREVER POSSIBLE. WHEN A
CHANGE IN THE LAYOUT IS DEEMED NECESSARY DUE TO A CON—
FLICTS, ADJUST PIPE AS NEEDED AND PROVIDE AS—BUILT DATA.

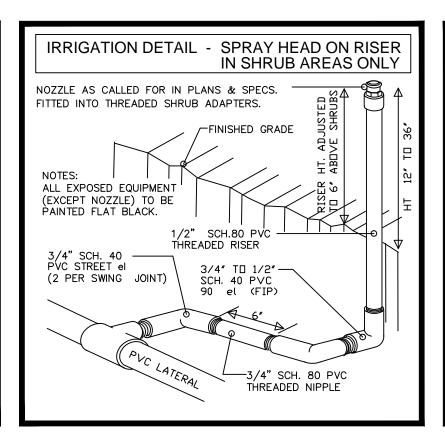
CONTRACTORS SHALL EMPLOY THE FULL SPECTRUM OF NOZZLE

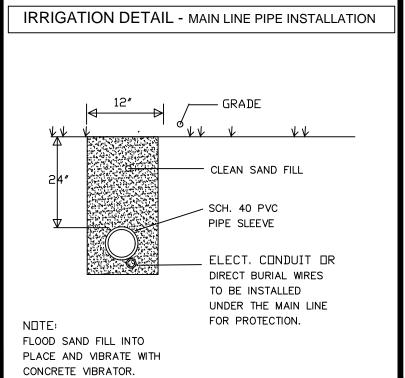
IRRIGATION DETAIL - PIPE SIZING & NOZZLE NOTES

PATTERS AVAILABLE FROM THE MANUFACTURER TO PROVIDE
THE CORRECT NOZZLES TO COVER THE LANDSCAPE AREAS AND
AVOID OVERSPRAY ONTO PAVED AREAS. THIS WOULD INCLUDE
BUT NOT BE LIMITED TO, ADJUSTABLE ARC NOZZLES, CENTER
STRIP, END STRIP & SIDE STRIP NOZZLES, AND OTHER BASIC
NOZZLES DESIGNED TO CONTROL OVERSPRAY ONTO AREAS NOT
INTENDED TO GET WET OR REQUIRED COVERAGE. THE USE OF
THESE NOZZLE TYPES IS IMPLIED AS PART OF THE BASE BID
PRICE AND REPRESENTS A SYSTEM INSTALLATION THAT IS
STANDARD TO THE INDUSTRY AND REQUIRED BY LOCAL CODES
FOR WATER CONSERVATION AND SAFETY PROTECTION AGAINST
WET SURFACES, SLIP & FALL SITUATIONS OR SKID ACCIDENT.

PIPES ARE SIZED SPECIFICALLY TO THE ANTICIPATE THE USE OF THE APPROPRIATE NOZZLE REQUIRED FOR ADEQUATE COVERAGE WITHOUT OVERSPRAY. THE PIPE SIZE IS DESIGNED WITH A REASONABLE MINIMUM CUSHION IN THE LINE SIZE THAT WILL ALLOW THE OWNER THE LATITUDE TO EFFECT NORMAL REPAIRS AND CHANGES OVER COMING YEARS. DO NOT REDUCE THE LINE SIZES FROM THE SCHEDULE SHOWN.

IRRIGATION DETAIL- SPRAY HEAD DETAIL SEE PLANS AND SPECS -6" POP-UP BODIES IN TURF AREAS. FOR NOZZLE SCHEDULES 12" POP-UP BODIES COORD. W/ LANDSCAPE -IN SHRUB AREAS. CONTRACTOR AND ADJUST ~~~~ HEADS TO MEET FINAL GRADE. NO 4" BODIES ACCEPTED ON JOB -SST COUPLER BARB FITTINGS FITTING SWING PIPE - PVC SECTION LINE ALL HEADS LOCATED IN GRASSED AREAS OR ADJACENT TO WALKS OR DRIVES SHALL BE MOUNTED WITH FLEXIBLE PIPE CONNECTIONS.





2 1/2" AND OVER THERE SHOULD BE A 2" MINIMUM BETWEEN THE INSIDE WALL OF THE SLEEVE AND THE OUTSIDE WALL OF THE PIPE. PIPE SLEEVING SCHEDULE PIPE SIZE SLEEVE SIZE 1" 2" 2 1/2" 1 1/4" 2 1/2" 3" 4"

IRRIGATION DETAIL - PIPE SLEEVE SCHEDULE

NOTE: SEE PIPE SLEEVING SCHEDULE FOR SLEEVE SIZES. FOR PIPES

SLEEVES THAT PROTECT TWO OR MORE LATERALS AND/OR MAINS IN THE SAME SLEEVE SHALL BE SIZED BY THE CONTRACTOR WITH THE SAME MINIMUM 2" CLEARANCE STANDARD FOR ALL PIPES.

2 1/2"+

6"

Call 48 hours before you dig in Florida

It's the Law! 1-800-432-4770

FP&L (305) 347-3900

Sunshine State One Call of Florida, Inc.

LANDSCAPE
ARCHITECT
CONSULTANTS
5215 W. Broward Boulevard

Thomas J. Laubenthal, RLA
TOM@LACFL.COM

LA-0000563

Katy M. Adler, RLA
KATY@LACFL.COM

LA-6667175

DATE REVISIONS:

Plantation, Florida 33317

P (954) 581-1110 F (9) 581-711

DATE: 12-22-16

SCALE: I" = XX'

DRAWING BY: AD

DESIGNED BY: AD

FLORIDA

HOLLYWOOD

DETAILS:

TION NOTES &

SPUS COMMON

PROJECT NO. 16-082

 \mathbb{E}

SHEET: IR-1 of 1

SPECIAL NOTE:

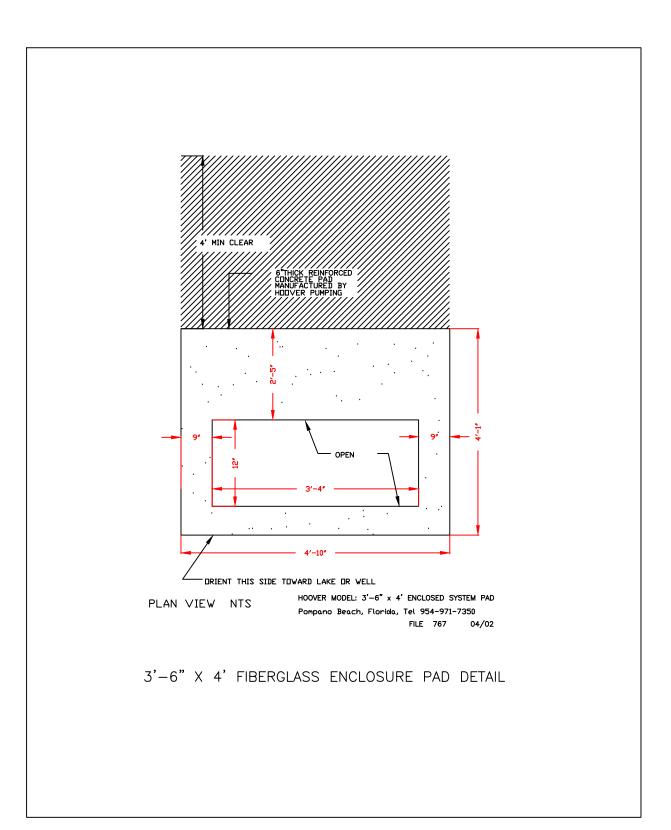
THIS PROJECT REQUIRES THE WORK AND COORDINATION BETWEEN 3 CONTRACTORS

- WELL CONTRACTOR
- **IRRIGATION CONTRACTOR**
- SITE ELECTRICAL CONTRACTOR

APPROX. WELL LOCATION

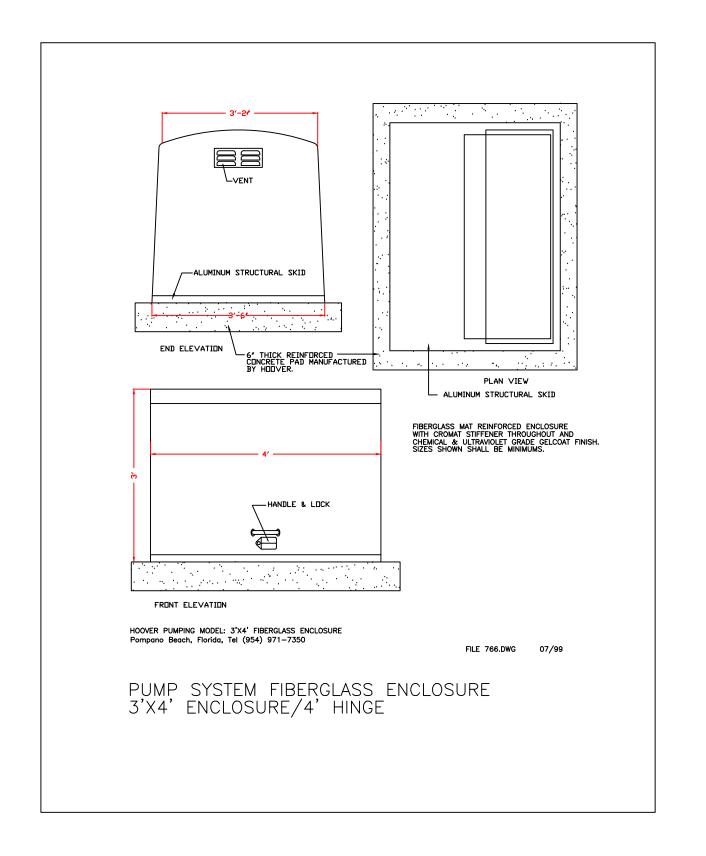






CONFIRM FINAL DIMENSION OF PUMP STATION AND ADJUST PAD SIZE AS NEEDED





PUMP AND WELL

GENERAL

Section Includes:

- Project Site
- Permit Requirements
- Construction Operations
- Description of Work Products

PROJECT SITE

A.Project Site is a Townhouse Development with a Common Area Irrigation System B.Owner = Liberia Economic & Social Development Inc. C. Evans Street & N. 22nd Avenue, Hollywood, FL Folio: 514204180080 D.See Well and Pump location on plan sheet IR-1. Pump & Well Specs on IR-3

REQUIRED PERMITS

A.SFWMD Water Use Permit is required for a 2" well with a 60 GPM capacity. B. Broward County Health Department Well Permit is required (954-467-4201 Craig English).

CONSTRUCTION OPERATIONS

- A. The Contractor shall be fully responsible for securing and maintaining this area in a clean, organized and workmanlike manner at all times.
- B. Contractor shall call for locations and plan their construction access route for all heavy equipment in and out of the site. This will include both well work and pump station renovations.
- C. Prior to construction the Contractor shall secure the site and establish their construction limits and install silt fencing to protect the adjacent ball fields from contamination from silt dredged up by the well construction.
- D.During all phases of work on the project, the Contractor shall remove any and all excess materials and debris from the site after the completion of each and every sequence and-or phase of the work.
- E. In existing areas of work remove debris and clean areas of the building and project site containing construction materials, debris, and spills on a daily basis to the satisfaction of the Owner.

DESCRIPTION OF WORK

1. Construction of a Well sized for a 2" drop pipe

The Contractor is responsible for all work associated with the Construction of a new 2" Well to an approximate

- Drill new well and purge the system until the well runs clean and free of debris, as well as providing a flow that will meet the demands of the system. 60 GPM minimum.
- Screen covered Open-End Pipe for well. At the head of the well the 2" down pipe shall be fitted with a Sch.80 Steel Galv. 2" tee that includes an inspection cap and a side port for connection and check valve with a 2" NPT threaded stub-out, as the

2. Contractor Clean Up and Site restoration

pick-up point for the start of the Irrigation System.

The Contractor is responsible to completely restore the site to a clean and manageable condition.

- Remove all accumulated silt and regrade as needed to maintain the intended flow of swales, as well as the removal of tire ruts from heavy equipment access.
- Replace all damages sod and any damaged irrigation piping and heads.

3. Irrigation Contractor - Pump Start Up and Purging the Main Lines, Valves and Heads

The Contractor is responsible to start up the Renovated Pump Station, operating from the New Well, and flush the entire main line system to remove accumulated silt and debris. This includes clear Irrigation Valves, section line pipe and individual heads for all zones served by the pump.

NOTES:

- Irrigation Contractor is responsible to provide the Concrete Pad and mount the Pump Station
- Electrical hook ups are part of this project coordinated with the Site Electrical Contractor.
- O Site Elect. Contractor to provide 208V Single Phase power to the point of a disconnect.
- Site Elect. Contractor to provide power from panel to pump station and clock.
- Site Elect. Contractor to provide Panel box with step down transformer and service outlet for the Irrigation Clock (115V)
- Site Elect. Contractor to provide Permits for the Site Electrical Work
- Irrigation Contractor to provide all Low Voltage wiring and conduit.

PRODUCTS


- Pump Station Renovations to meet the standards of the Rainbird LC1500 1.5HP Pump Station or equal, to provide 60 GPM minimum at 40.
- Suction Line Pipe and connections to be Sch.80 galvanized steel, plus new gaskets
- Well piping and intake screens to meet industry standards for South Florida.

SEQUENCE OF CONSTRUCTION

- Permit Applications for the SFWMD are already approved.
- Permit Applications to be filed with the Broward County Health Dept., requiring lead time for approval.

- Pump Station pad and pump (fabricated off site) and mounted to the slab on-site.
- New Well Construction including inspection tee.
- Provide final documentation on well size, depth and capacity as required by SFWMD. • Site Clean Up of all silt and debris.
- Complete connections to Main Line System and purge the lines including zone lines.
- Final Clean Up and site restoration (sod + irrigation coverage) • Close Out / File As-built info for Well Permits with Broward County and SFWMD.

Revised 12-16-16



ARCHITECT CONSULTANTS 5215 W. Broward Boulevard Plantation, Florida 33317 P (954) 581-1110 F (9) 581-7118 Thomas J. Laubenthal, RLA

TOM@LACFL.COM

Katy M. Adler, RLA KATY@LACFL.COM

LA-6667175

DATE	REVISIONS:

SCALE: N.T.S. DRAWING BY: AD

DESIGNED BY: AD

NOIL 4 CIFIC, PE S

αŏ

S

AIL

N O

4

9

2

 \mathcal{O} PAR

ONS **ΜΜ**Ο \mathcal{O} ျှင

PROJECT NO. 16-082

SHEET: **IR-3** of 3

