This Document Prepared by: Record and Return To:

Ginger E. Wald, Esquire Billing, Cochran, Heath, Lyles, Mauro, & Ramsey, P.A. 515 East Las Olas Boulevard, Sixth Floor Fort Lauderdale, Florida 33301

#### QUIT-CLAIM DEED

THIS QUIT-CLAIM DEED is made this \_\_\_\_\_ day of \_\_\_\_\_\_, 2015, by **WEST LAKE COMMUNITY DEVELOPMENT DISTRICT**, a local unit of special purpose government established pursuant to Chapter 190, Florida Statutes, with an address at c/o Severn Trent Services, 210 N. University Drive, Suite 702, Coral Springs, Florida 33071 ("**Grantor**"), to the CITY OF HOLLYWOOD, FLORIDA, a municipal corporation, with an address at 2600 Hollywood Blvd., Hollywood, Florida 33020-4807 ("**Grantee**").

#### WITNESSETH:

That the Grantor, for and in consideration of the sum of Ten and no/100 Dollars (\$10.00) and other good and valuable consideration to the Grantor in hand paid by the Grantee, the receipt whereof is hereby acknowledged, the Grantor does hereby remise, release and quit-claim unto the Grantee forever, all the right, title, interest, claim and demand which Grantor has in and to the following described real property located in Broward County, Florida (the "**Property**"), to wit:

### SEE EXHIBIT "A" ATTACHED HERETO AND MADE A PART HEREOF

SUBJECT TO covenants, easements, and restrictions of record; matters of the plat; existing zoning and government regulations; and taxes for the current year.

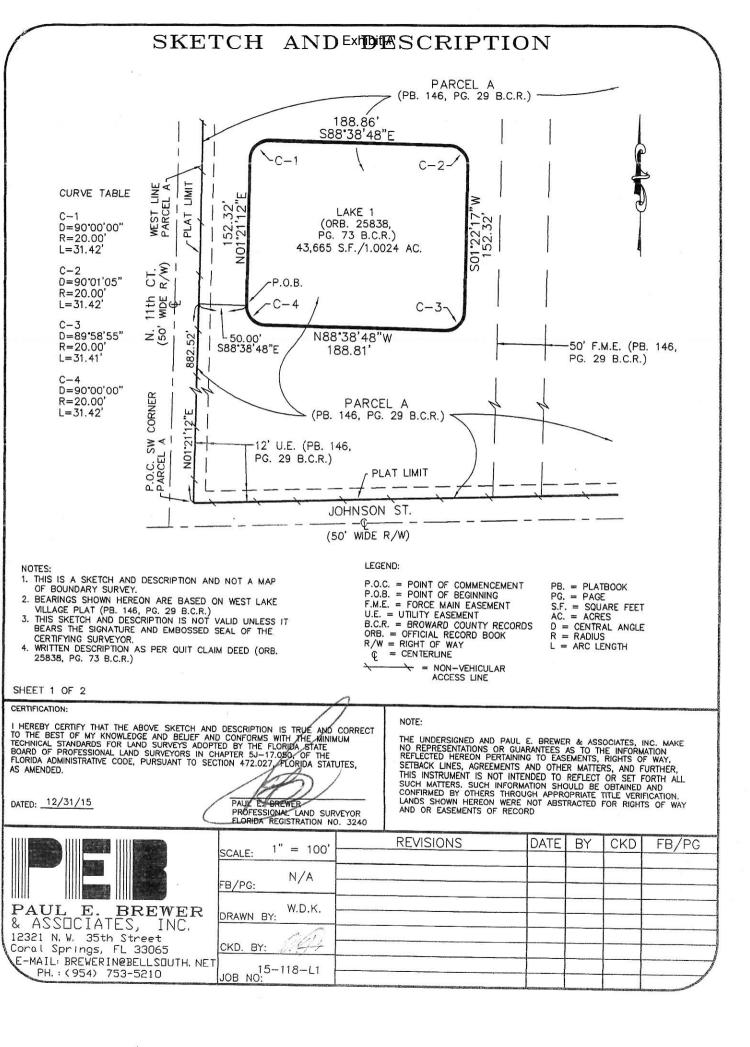
TO HAVE AND TO HOLD the same together with all and singular the appurtenances thereunto belonging or in anywise appertaining, and all the estate, right, title, interest, lien, equity and claim whatsoever of the Grantor, either in law or equity, for the proper use, benefit and profit of the said Grantee forever.

## Exhibit A

IN WITNESS WHEREOF, the Grantor h	nas signed and sealed these presents the day and year first
above written. WITNESSES:	GRANTOR:
Elangan Elizaboth Kaufman Print Name	WEST LAKE COMMUNITY DEVELOPMENT DISTRICT  By: Print Name: John Vettur  Title: Chairman
Print Name	
STATE OF FLORIDA )  COUNTY OF BROWARD )	
The foregoing instrument was acknowledged by John Vetter as	before me this 10th day of December, 2015, Charman of WEST LAKE COMMUNITY is personally known to me or who produced on behalf of the company.
My commission expires:	NOTARY PUBLIC, State of Florida at Large
Serial No.:	Print name: GNGEL E. WAND

## Exhibit A

# EXHIBIT "A" LAND DESCRIPTION



# SKETCH AND EXHIBITION

#### DESCRIPTION:

A PORTION OF PARCEL "A", OF WEST LAKE VILLAGE PLAT, AS RECORDED IN PLAT BOOK 146, AT PAGE 29 OF THE PUBLIC RECORDS OF BROWARD COUNTY, FLORIDA, MORE PARTICULARLY DESCRIBED AS FOLLOWS:

COMMENCE AT THE SOUTHWEST CORNER OF SAID PARCEL "A";

THENCE NORTH 01'21'12" EAST, ON THE WEST LINE OF SAID PARCEL "A", A DISTANCE OF 882.52 FEET;

THENCE SOUTH 88'38'48" EAST, A DISTANCE OF 50.00 FEET TO THE POINT OF BEGINNING; THENCE NORTH 01'21'12" EAST, A DISTANCE OF 152.32 FEET TO THE BEGINNING OF A TANGENT CURVE CONCAVE TO THE SOUTHEAST:

THENCE NORTHEASTERLY, ON THE ARC OF SAID CURVE HAVING A RADIUS OF 20.00 FEET, A CENTRAL ANGLE OF 90.00'00", AND AN ARC DISTANCE OF 31.42 FEET TO A POINT OF TANGENCY;

THENCE SOUTH 88'38'48" EAST, A DISTANCE OF 188.86 FEET TO THE BEGINNING OF A TANGENT CURVE CONCAVE TO THE SOUTHWEST;

THENCE SOUTHEASTERLY, ON THE ARC OF SAID CURVE HAVING A RADIUS OF 20.00 FEET, A CENTRAL ANGLE OF 90'01'05", AND AN ARC DISTANCE OF 31.42 FEET TO A POINT OF TANGENCY:

THENCE SOUTH 01°22'17" WEST, A DISTANCE OF 152.32 FEET TO THE BEGINNING OF A TANGENT CURVE CONCAVE TO THE NORTHWEST;

THENCE SOUTHWESTERLY, ON THE ARC OF SAID CURVE HAVING A RADIUS OF 20.00 FEET, A CENTRAL ANGLE OF 89'58'55", AND AN ARC DISTANCE OF 31.41 FEET TO A POINT OF TANGENCY;


THENCE NORTH 88'38'48" WEST, A DISTANCE OF 188.81 FEET TO THE BEGINNING OF A TANGENT CURVE CONCAVE TO THE NORTHEAST:

THENCE NORTHWESTERLY, ON THE ARC OF SAID CURVE HAVING A RADIUS OF 20.00 FEET, A CENTRAL ANGLE OF 90'00'00", AND AN ARC DISTANCE OF 31.42 FEET TO A POINT OF TANGENCY AND THE POINT OF BEGINNING.

SAID LANDS LYING IN THE CITY OF HOLLYWOOD, BROWARD COUNTY, FLORIDA, CONTAINING 43,665 SQUARE FEET (1.0024 ACRES) MORE OR LESS.

SHEET 2 OF 2

	SCALE: N/A	REVISIONS	DATE	BY	CKD	FB/PG
	FB/PG: N/A					
PAUL E. BREWER	DRAWN BY: W.D.K.					
& ASSOCIATES, INC. 12321 N. W. 35th Street	CKD. BY: AL					
Coral Springs, FL 33065 E-MAIL: BREWERIN@BELLSDUTH. NET PH.: (954) 753-5210	15-118-L1					



#### SKETCH AND EXHIBITES CRIPTION

#### DESCRIPTION:

A PORTION OF PARCEL "A", OF WEST LAKE VILLAGE PLAT, AS RECORDED IN PLAT BOOK 146, AT PAGE 29 OF THE PUBLIC RECORDS OF BROWARD COUNTY, FLORIDA, MORE PARTICULARLY DESCRIBED AS FOLLOWS:

COMMENCE AT THE SOUTHWEST CORNER OF SAID PARCEL "A";

THENCE NORTH 01°21'12" EAST, ON THE WEST LINE OF SAID PARCEL "A", A DISTANCE OF 857.56 FEET;

THENCE SOUTH 88'38'48" EAST, A DISTANCE OF 398.85 FEET TO THE POINT OF BEGINNING; THENCE NORTH 01'22'17" EAST, A DISTANCE OF 364.04 FEET TO THE BEGINNING OF A TANGENT CURVE CONCAVE TO THE SOUTHEAST;

THENCE NORTHEASTERLY, ON THE ARC OF SAID CURVE HAVING A RADIUS OF 22.00 FEET, A CENTRAL ANGLE OF 98'44'03", AND AN ARC DISTANCE OF 37.91 FEET TO A POINT OF COMPOUND CURVATURE WITH A CURVE CONCAVE TO THE SOUTHWEST;

THENCE SOUTHEASTERLY, ON THE ARC OF SAID CURVE HAVING A RADIUS OF 41.00 FEET, A CENTRAL ANGLE OF 29'59'16", AND AN ARC DISTANCE OF 21.46 FEET TO A POINT OF COMPOUND CURVATURE WITH A CURVE CONCAVE TO THE SOUTHWEST;

THENCE SOUTHEASTERLY, ON THE ARC OF SAID CURVE HAVING A RADIUS OF 266.00 FEET, A CENTRAL ANGLE OF 4810'19", AND AN ARC DISTANCE OF 223.64 FEET TO A POINT OF TANGENCY:

THENCE SOUTH 01°44'06" EAST, A DISTANCE OF 159.60 FEET TO THE BEGINNING OF A TANGENT CURVE CONCAVE TO THE NORTHWEST;

THENCE SOUTHWESTERLY, ON THE ARC OF SAID CURVE HAVING A RADIUS OF 41.00 FEET, A CENTRAL ANGLE OF 90°00'00", AND AN ARC DISTANCE OF 64.40 FEET TO A POINT OF TANGENCY;

THENCE SOUTH 88"15"54" WEST, A DISTANCE OF 91.15 FEET TO THE BEGINNING OF A TANGENT CURVE CONCAVE TO THE NORTHEAST;

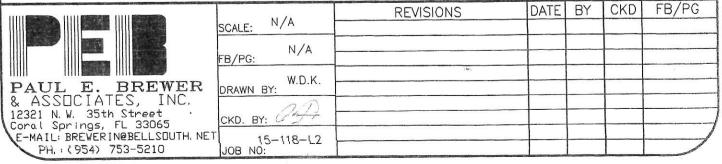
THENCE NORTHWESTERLY, ON THE ARC OF SAID CURVE HAVING A RADIUS OF 20.00 FEET, A CENTRAL ANGLE OF 65°57'11", AND AN ARC DISTANCE OF 23.02 FEET TO A POINT OF REVERSE CURVATURE WITH A CURVE CONCAVE TO THE SOUTHWEST;

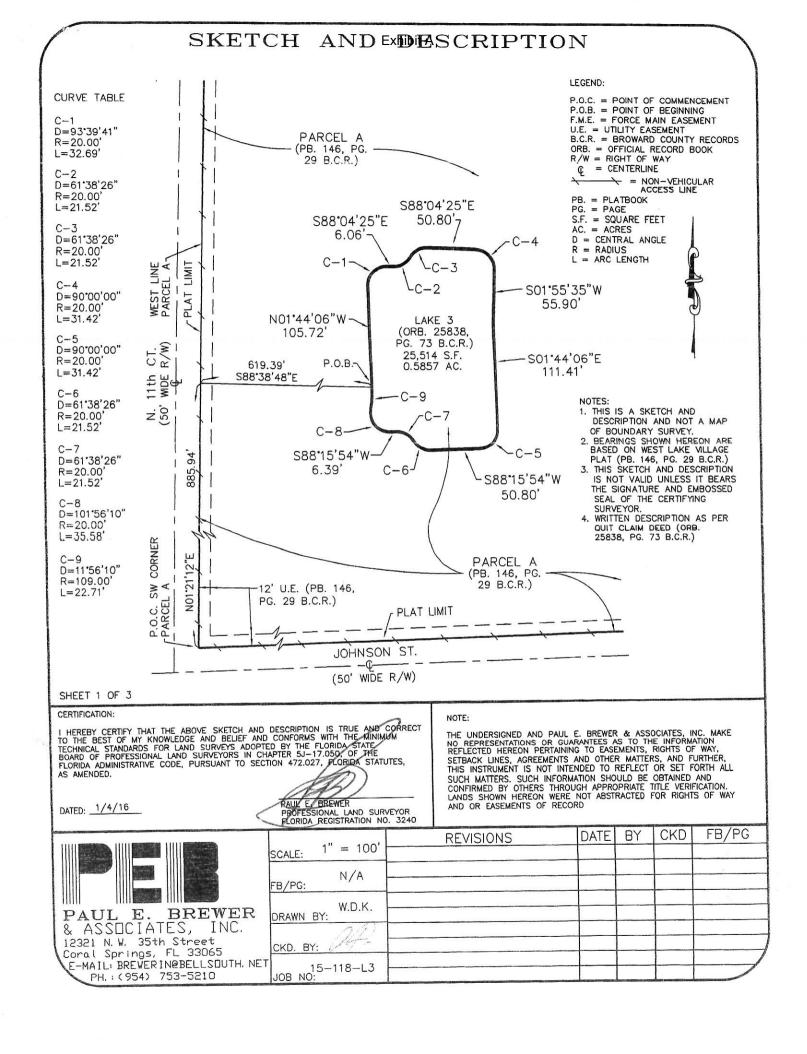
THENCE NORTHWESTERLY, ON THE ARC OF SAID CURVE HAVING A RADIUS OF 72.00 FEET, A CENTRAL ANGLE OF 02°22'41", AND AN ARC DISTANCE OF 2.99 FEET TO A POINT OF REVERSE CURVATURE WITH A CURVE CONCAVE TO THE NORTHEAST;

THENCE NORTHWESTERLY, ON THE ARC OF SAID CURVE HAVING A RADIUS OF 20.00 FEET, A CENTRAL ANGLE OF 29°31'53", AND AN ARC DISTANCE OF 10.31 FEET TO A POINT OF TANGENCY AND THE POINT OF BEGINNING.

SAID LANDS LYING IN THE CITY OF HOLLYWOOD, BROWARD COUNTY, FLORIDA, CONTAINING 51,916 SQUARE FEET (1.1918 ACRES) MORE OR LESS.

SHEET 2 OF 2





## SKETCH ANDEXHIDESCRIPTION

DESCRIPTION:

A PORTION OF PARCEL "A", OF WEST LAKE VILLAGE PLAT, AS RECORDED IN PLAT BOOK 146, AT PAGE 29 OF THE PUBLIC RECORDS OF BROWARD COUNTY, FLORIDA, MORE PARTICULARLY DESCRIBED AS FOLLOWS:

COMMENCE AT THE SOUTHWEST CORNER OF SAID PARCEL "A";

THENCE NORTH 01'21'12" EAST, ON THE WEST LINE OF SAID PARCEL "A", A DISTANCE OF 885.94 FEET;

THENCE SOUTH 88'38'48" EAST, A DISTANCE OF 619.39 FEET TO THE POINT OF BEGINNING; THENCE NORTH 01'44'06" WEST, A DISTANCE OF 105.72 FEET TO THE BEGINNING OF A TANGENT CURVE CONCAVE TO THE SOUTHEAST;

THENCE NORTHEASTERLY, ON THE ARC OF SAID CURVE HAVING A RADIUS OF 20.00 FEET, A CENTRAL ANGLE OF 93°39'41", AND AN ARC DISTANCE OF 32.69 FEET TO A POINT OF TANGENCY;

THENCE SOUTH 88°04'25" EAST. A DISTANCE OF 6.06 FEET TO THE BEGINNING OF A TANGENT CURVE CONCAVE TO THE NORTHWEST;

THENCE NORTHEASTERLY, ON THE ARC OF SAID CURVE HAVING A RADIUS OF 20.00 FEET. A CENTRAL ANGLE OF 61\*38'26", AND AN ARC DISTANCE OF 21.52 FEET TO A POINT OF REVERSE CURVATURE WITH A CURVE CONCAVE TO THE SOUTHEAST;

THENCE NORTHEASTERLY, ON THE ARC OF SAID CURVE HAVING A RADIUS OF 20.00 FEET, A CENTRAL ANGLE OF 61°38'26", AND AN ARC DISTANCE OF 21.52 FEET TO A POINT OF TANGENCY;

THENCE SOUTH 88'04'25" EAST, A DISTANCE OF 50.80 FEET TO THE BEGINNING OF A TANGENT CURVE CONCAVE TO THE SOUTHWEST;

THENCE SOUTHEASTERLY, ON THE ARC OF SAID CURVE HAVING A RADIUS OF 20.00 FEET, A CENTRAL ANGLE OF 90°00'00", AND AN ARC DISTANCE OF 31.42 FEET TO A POINT OF TANGENCY;

THENCE SOUTH 01°55'35" WEST, A DISTANCE OF 55.90 FEET;

THENCE SOUTH 01°44'06" EAST, A DISTANCE OF 111.41 FEET TO THE BEGINNING OF A TANGENT CURVE CONCAVE TO THE NORTHWEST;

THENCE SOUTHWESTERLY, ON THE ARC OF SAID CURVE HAVING A RADIUS OF 20.00 FEET, A CENTRAL ANGLE OF 90°00'00", AND AN ARC DISTANCE OF 31.42 FEET TO A POINT OF TANGENCY;

THENCE SOUTH 88"15'54" WEST, A DISTANCE OF 50.80 FEET TO THE BEGINNING OF A TANGENT CURVE CONCAVE TO THE NORTHEAST;

THENCE NORTHWESTERLY, ON THE ARC OF SAID CURVE HAVING A RADIUS OF 20.00 FEET, A CENTRAL ANGLE OF 61\*38'26", AND AN ARC DISTANCE OF 21.52 FEET TO A POINT OF REVERSE CURVATURE WITH A CURVE CONCAVE TO THE SOUTHWEST;

THENCE NORTHWESTERLY, ON THE ARC OF SAID CURVE HAVING A RADIUS OF 20.00 FEET, A CENTRAL ANGLE OF 61'38'26", AND AN ARC DISTANCE OF 21.52 FEET TO A POINT OF TANGENCY:

THENCE SOUTH 88"15'54" WEST, A DISTANCE OF 6.39 FEET TO THE BEGINNING OF A TANGENT CURVE CONCAVE TO THE NORTHEAST;

SHEET 2 OF 3 BY CKD FB/PG DATE REVISIONS N/A SCALE: N/A FB/PG: W.D.K. BREWER PAUL E. DRAWN BY: & ASSOCIATES, INC. 12321 N. W. 35th Street CKD. BY: Coral Springs, FL 33065 E-MAIL: BREWERIN@BELLSOUTH, NET 15-118-L3 PH.: (954) 753-5210 JOB NO:

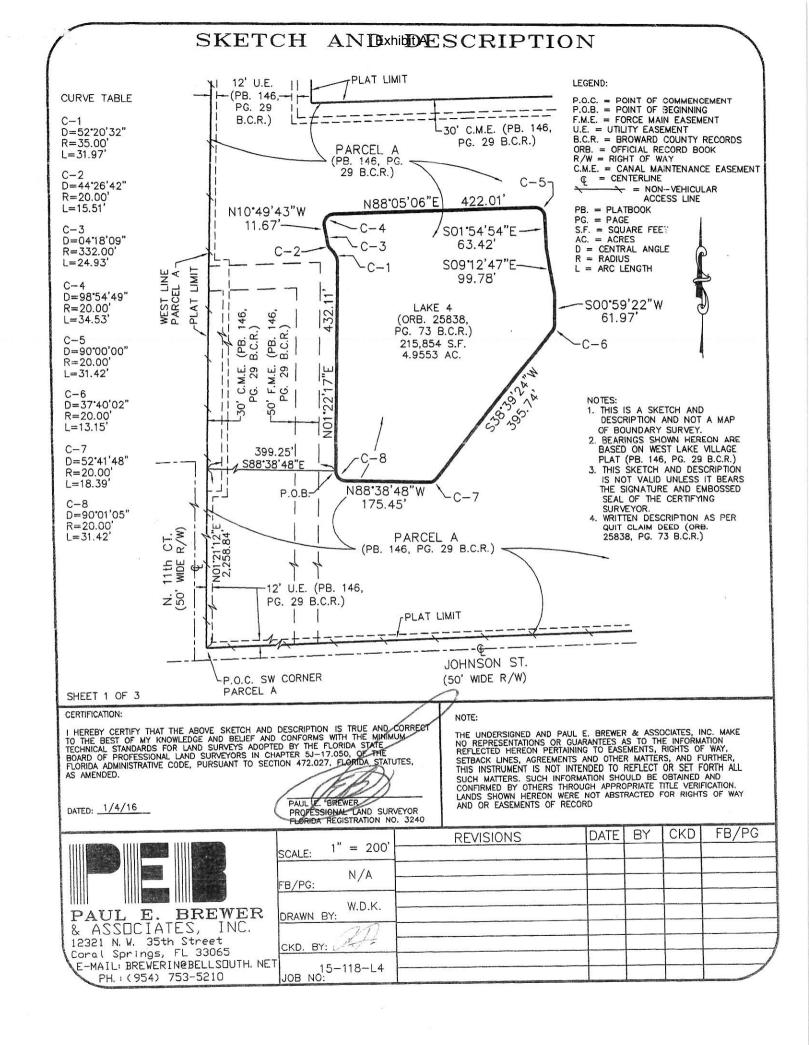
## SKETCH AND Ahib DESCRIPTION

THENCE NORTHWESTERLY, ON THE ARC OF SAID CURVE HAVING A RADIUS OF 20.00 FEET, A CENTRAL ANGLE OF 101°56'10", AND AN ARC DISTANCE OF 35.58 FEET TO A POINT OF REVERSE CURVATURE WITH A CURVE CONCAVE WESTERLY;

THENCE NORTHERLY, ON THE ARC OF SAID CURVE HAVING A RADIUS OF 109.00 FEET, A CENTRAL ANGLE OF 11.56'10", AND AN ARC DISTANCE OF 22.71 FEET TO A POINT OF TANGENCY AND THE POINT OF BEGINNING.

SAID LANDS LYING IN THE CITY OF HOLLYWOOD, BROWARD COUNTY, FLORIDA, CONTAINING 25,514 SQUARE FEET (0.5857 ACRES) MORE OR LESS.

SHEET 3 OF 3 FB/PG CKD DATE REVISIONS N/A SCALE: N/A FB/PG: W.D.K. PAUL E. BREWER & ASSOCIATES, INC. DRAWN BY: 12321 N. W. 35th Street CKD. BY: 🗷 Coral Springs, FL 33065 E-MAIL: BREWERIN@BELLSOUTH. NET 15-118-L3 JOB NO: PH.: (954) 753-5210



## SKETCH AND CRIPTION

#### DESCRIPTION:

CHEET 2 OF 3

A PORTION OF PARCEL "A", OF WEST LAKE VILLAGE PLAT, AS RECORDED IN PLAT BOOK 146, AT PAGE 29 OF THE PUBLIC RECORDS OF BROWARD COUNTY, FLORIDA, MORE PARTICULARLY DESCRIBED AS FOLLOWS:

COMMENCE AT THE SOUTHWEST CORNER OF SAID PARCEL "A";

THENCE NORTH 01°21'12" EAST, ON THE WEST LINE OF SAID PARCEL "A", A DISTANCE OF 2,258.84 FEET;

THENCE SOUTH 88'38'48" EAST, A DISTANCE OF 399.25 FEET TO THE POINT OF BEGINNING; THENCE NORTH 01'22'17" EAST, A DISTANCE OF 432.11 FEET TO THE BEGINNING OF A TANGENT CURVE CONCAVE TO THE SOUTHWEST;

THENCE NORTHWESTERLY, ON THE ARC OF SAID CURVE HAVING A RADIUS OF 35.00 FEET, A CENTRAL ANGLE OF 52°20'32", AND AN ARC DISTANCE OF 31.97 FEET TO A POINT OF REVERSE CURVATURE WITH A CURVE CONCAVE TO THE NORTHEAST;

THENCE NORTHWESTERLY, ON THE ARC OF SAID CURVE HAVING A RADIUS OF 20.00 FEET, A CENTRAL ANGLE OF 44'26'42", AND AN ARC DISTANCE OF 15.51 FEET TO A POINT OF REVERSE CURVATURE WITH A CURVE CONCAVE SOUTHWESTERLY;

THENCE NORTHWESTERLY, ON THE ARC OF SAID CURVE HAVING A RADIUS OF 332.00 FEET, A CENTRAL ANGLE OF 0418'09", AND AN ARC DISTANCE OF 24.93 FEET TO A POINT OF TANGENCY:

THENCE NORTH 10°49'43" WEST, A DISTANCE OF 11.67 FEET TO THE BEGINNING OF A TANGENT CURVE CONCAVE TO THE SOUTHEAST;

THENCE NORTHEASTERLY, ON THE ARC OF SAID CURVE HAVING A RADIUS OF 20.00 FEET, A CENTRAL ANGLE OF 98°54'49", AND AN ARC DISTANCE OF 34.53 FEET TO A POINT OF TANGENCY:

THENCE NORTH 88.05'06" EAST, A DISTANCE OF 422.01 FEET TO THE BEGINNING OF A TANGENT CURVE CONCAVE TO THE SOUTHWEST;

THENCE SOUTHEASTERLY, ON THE ARC OF SAID CURVE HAVING A RADIUS OF 20.00 FEET, A CENTRAL ANGLE OF 90°00'00", AND AN ARC DISTANCE OF 31.42 FEET TO A POINT OF TANGENCY:

THENCE SOUTH 01°54'54" EAST, A DISTANCE OF 63.42 FEET; THENCE SOUTH 09°12'47" EAST, A DISTANCE OF 99.78 FEET;

THENCE SOUTH 00'59'22" WEST, A DISTANCE OF 61.97 FEET TO THE BEGINNING OF A

TANGENT CURVE CONCAVE TO THE NORTHWEST;

THENCE SOUTHWESTERLY, ON THE ARC OF SAID CURVE HAVING A RADIUS OF 20.00 FEET, A CENTRAL ANGLE OF 37'40'02", AND AN ARC DISTANCE OF 13.15 FEET TO A POINT OF TANGENCY;

THENCE SOUTH 38'39'24" WEST. A DISTANCE OF 395.74 FEET TO THE BEGINNING OF A

TANGENT CURVE CONCAVE TO THE NORTHWEST;

THENCE SOUTHWESTERLY, ON THE ARC OF SAID CURVE HAVING A RADIUS OF 20.00 FEET, A CENTRAL ANGLE OF 52°41'48", AND AN ARC DISTANCE OF 18.39 FEET TO A POINT OF TANGENCY;

SILLI Z OI S	The state of the s		In ATE	OV	CIVI	FB/PG	
	11.74	REVISIONS	DATE	BY	CKD	FB/FG	_
	SCALE: N/A						_
	N /A					1	_
	FB/PG: N/A						_
							,000.0 (100.00
PAUL E. BREWER	DRAWN BY: W.D.K.						
& ASSOCIATES, INC.	20/11						
12321 N. W. 35th Street	OUD DY STATE						_
Coral Springs, FL 33065	CKD. BY:						7
E-MAIL: BREWERIN@BELLSOUTH. NE					+		9
PH (954) 753-5210	LIOR NO:	1				The same of the sa	

# SKETCH AND HIDE ESCRIPTION

THENCE NORTH 88'38'48" WEST, A DISTANCE OF 175.45 FEET TO THE BEGINNING OF A TANGENT CURVE CONCAVE TO THE NORTHEAST;

THENCE NORTHWESTERLY, ON THE ARC OF SAID CURVE HAVING A RADIUS OF 20.00 FEET, A CENTRAL ANGLE OF 90'01'05", AND AN ARC DISTANCE OF 31.42 FEET TO A POINT OF TANGENCY AND THE POINT OF BEGINNING.

SAID LANDS LYING IN THE CITY OF HOLLYWOOD, BROWARD COUNTY, FLORIDA, CONTAINING 215,854 SQUARE FEET (4.9553 ACRES) MORE OR LESS.

SHEET 3 OF 3

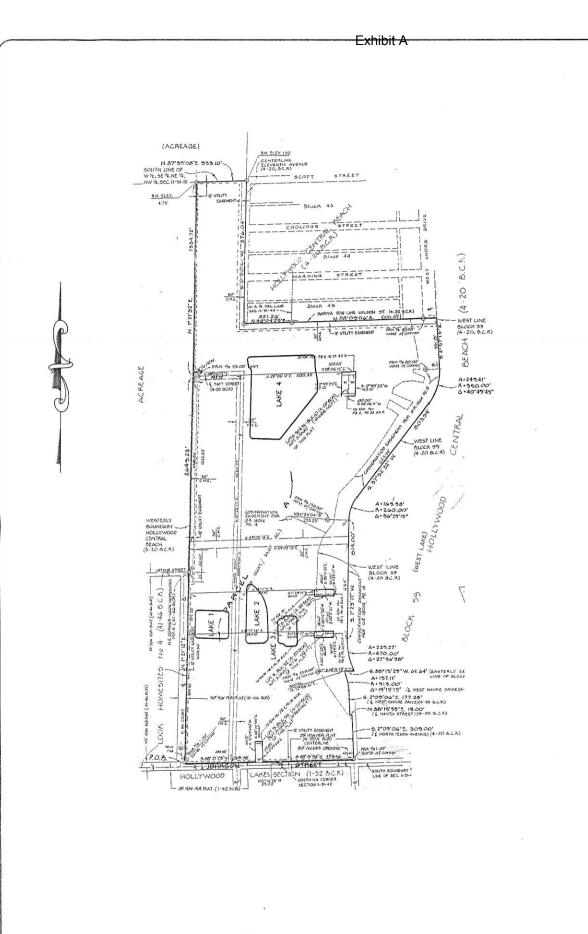


PAUL E. BREWER

& ASSOCIATES, INC.
12321 N. W. 35th Street
Coral Springs, FL 33065
E-MAIL: BREWERIN@BELLSOUTH. NET
PH.: (954) 753-5210

SCALE: N/A	REVISIONS	DATE	BA	CKD	FB/PG
FB/PG:					
DRAWN BY:					
CKD. BY:					
15-118-L4 JOB NO:					

DEVICIONS



WEST LAKE VILLAGE PLAT

FOR:
WEST LAKE COMMUNITY
DEVELOPMENT DISTRICT

PAUL E. BREWER 8 ASDICIATES, INC. 12221 N.W. 35th Street Corn. Springs, R. 33065 Ph. 15547 753-7810 FAX 15547 753-7813 F-Mail: Preserinteelisouth.net



