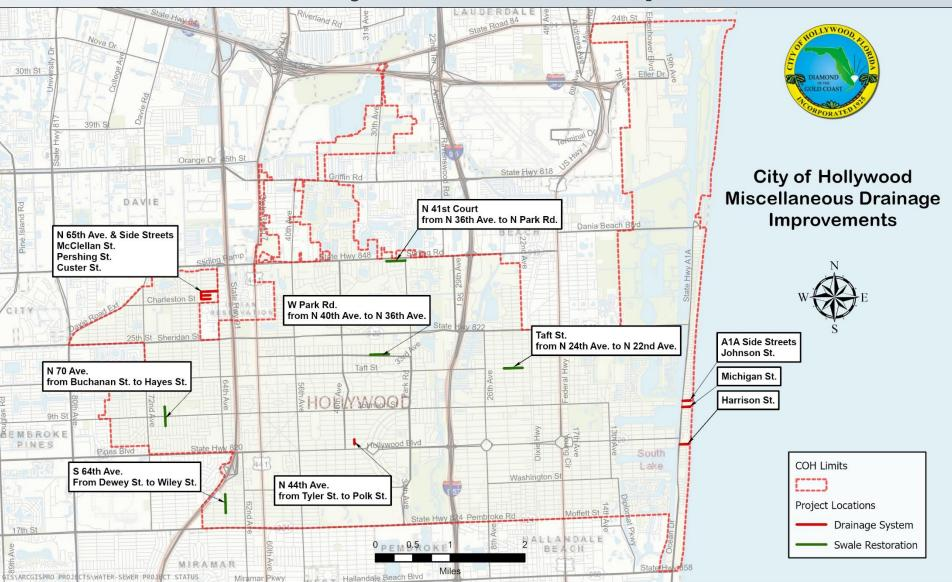


MISCELLANEOUS DRAINAGE IMPROVEMENTS

CITY PROJECT No. 21-11047



Project Location Map



Project Scope

■ Installation of Drainage Systems

- ❖N 65 Ave & Side Streets McClellan St., Pershing St. and Custer St.
- ❖N 44th Ave. from Tyler St. to Polk St.

■ Repair & Replacement of existing Drainage Components

A1A Side Streets - Harrison St, Michigan St. and Johnson St.

■ Pilot Swale Restoration Program

- N 70 Ave from Buchanan St to Hayes St
- S 64th Ave from Wiley St to Dewey St
- W Park Rd from N 40th Ave to N 36th Ave
- N 41ST Ct from N 36th Ave to N Park Rd
- Taft St from N 24th Ave to N 22nd Ave




Key Improvements 1 – Stormwater Pipe



 Install / replace approximately 3,500 feet of stormwater pipes



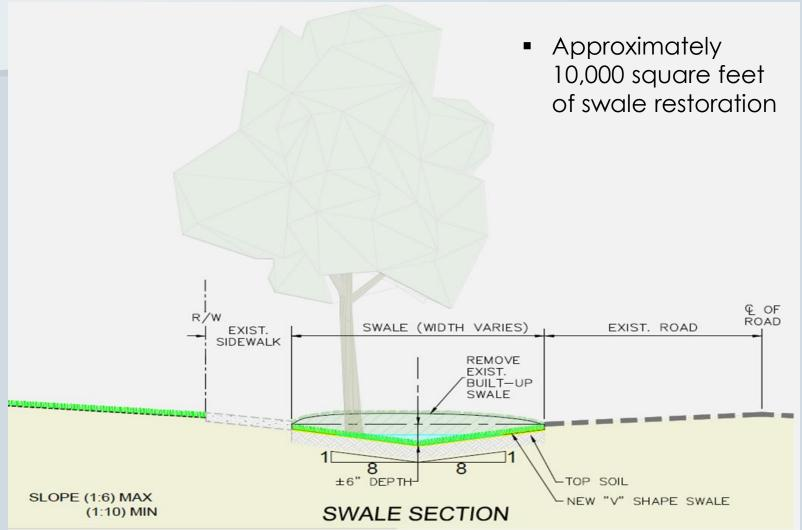
Key Improvements 2 – Drainage Structure



Install / replace approximately 40 drainage structures



Key Improvements 3 – Swale Restoration



Project Statistics

■ Project start date: February 2022

■ Project cost: \$1,084,710.00

■ Final completion date: February 2023



















Thank You

